

Planning and Zoning 1975 Lakeside Parkway, Suite 350 Tucker, GA 30084 Phone: 678-597-9040 Website: www.tuckerga.gov

Land Use Petition Application

Type of Application:
 Rezoning
 Comprehensive Plan Amendment
 Special Land Use Permit

 Concurrent Variance

 Xi Modification

APPLICANT INFORMATION					
Applicant is the:	🛛 Property Own	er 🗌 Owner'	s Agent 🛛	Contract Purchaser	
Name: SDM Northla	ke, LLC				
Address: 445 Bisho	p Street, Suite 100				
City: Atlanta		State: Georgia		Zip: 30318	
Contact Name: St	eve Martin				
Phone: 470-235-350	00		Email: ^{sdm@sdr}	mpartners.com	
		OWNER INF	ORMATION		
Name: Same as app	blicant.				
Address:					
City:		State:		Zip:	
Contact Name:		,			
Phone:	Phone: Email:				
PROPERTY INFORMATION					
Property Address: 2245 & 2249 Northlake Parkway					
Present Zoning District(s): NL-4 Requested Zoning District(s): N/A			ning District(s): N/A		
Present Land Use	Present Land Use Category: Regional Activity Center Requested Land Use Category: N/A				
Land District: 18	Land District: ¹⁸ Land Lot(s): ²¹⁰			Acreage: ^{7.29}	
Adaptive re-use conversion of office building to multifamily of Proposed Development:adjacent property that effects subject property					
Concurrent Variance(s): None					
RESIDENTIAL DEVELOPMENT					
No. of Lots/Dwelli	ng Units: 80 du	g Units: 80 du Dwelling Unit Size (Sq. Ft.): varies		Density: 11 du/ac	
NON-RESIDENTIAL DEVELOPMENT					
No. of Buildings/Lots: N/A Total Building Sq. Ft.: N/A		Density: N/A RECEIVED			
				CITY OF TUCKER	

LAND USE PETITION APPLICATION - REVISED DECEMBER 2021

04/19/2022

PLANNING & ZONING DEPARTMENT

APPLICANT'S CERTIFICATION

THE UNDERSIGNED BELOW STATES UNDER OATH THAT THEY ARE AUTHORIZED TO MAKE THIS APPLICATION. THE UNDERSIGNED IS AWARE THAT NO APPLICATION OR REAPPLICATION AFFECTING THE SAME LAND SHALL BE ACTED UPON WITHIN 24 MONTHS FROM THE DATE OF LAST ACTION BY THE MAYOR AND CITY COUNCIL.

Signature of Applicant

SDM Northlake, LLC - Steven D. Martin, Manager

Type or Print Name and Title 4-5-2022 ure of Notary Public Date Notary

Date

RECEIVED CITY OF TUCKER

04/19/2022

LAND USE PETITION APPLICATION - REVISED DECEMBER 2021

PLANNING & ZONING DEPARTMENT

PROPERTY OWNER'S CERTIFICATION

I do solemnly swear and attest, subject to criminal penalties for false swearing, that I am the legal owner, as reflected in the records of DeKalb County, Georgia, of the property identified below, which is the subject of the attached Land Use Petition before the City of Tucker, Georgia. As the legal owner of record of the subject property, I hereby authorize the individual named below to act as the applicant in the pursuit of the Application for Rezoning (RZ), Comprehensive Plan Amendment (CA), Special Land Use Permit (SLUP), Modification (M) & Concurrent Variance (CV) in request of the items indicated below.

I, SDM Northlake, LLC	, authorize, SDM Northlake, LLC c/o Morris, Manning & Martin, LLF
(Property Owner)	(Applicant)
to file for <u>Modification</u>	, at2245 & 2249 Northlake Parkway
(RZ, CA, SLUP, M, CV)	(Address)
on this date <u>April</u>	11, 20 ²²
(Month)	(Day)

- I understand that if a rezoning is denied or assigned a zoning classification other than the classification requested in the application, then no portion of the same property may again be considered for rezoning for a period of twenty-four (24) months from the date of the mayor and city councils' final decision.
- I understand that if an application for a special land use permit affecting all or a portion of the same property for which an application for the same special land use was denied shall not be submitted before twenty-four (24) months have passed from the date of final decision by the mayor and city council on the previous special land use permit.
- I understand that failure to supply all required information (per the relevant Applicant Checklists and requirements of the Tucker Zoning Ordinance) will result in REJECTION OF THE APPLICATION.
- I understand that preliminary approval of my design plan does not authorize final approval of my zoning or signage request. I agree to arrange additional permitting separately, after approval is obtained.
- I understand that representation associated with this application on behalf of the property owner, project coordinator, potential property owner, agent or such other representative shall be binding.

Signature of Property Owner


SDM Northlake, LLC - Steven D. Martin, Manager

Type or Print Name and Title

Signature of Notary Public

Date

Date



RECEIVED CITY OF TUCKER

LAND USE PETITION APPLICATION - REVISED DECEMBER 2021

04/19/2022

PLANNING & ZONING DEPARTMENT



Planning and Zoning 1975 Lakeside Parkway, Suite 350 Tucker, GA 30084 Phone: 678-597-9040 Website: www.tuckerga.gov

Land Use Petition Application Checklist

FOR ALL REZONINGS, COMPREHENSIVE PLAN AMENDMENTS, SPECIAL LAND USE PERMITS, MODIFICATIONS, AND CONCURRENT VARIANCES

REQUIRED ITEMS	NUMBER OF COPIES	CHECK √
Pre-Application Meeting	• In Person	X
One (1) digital copy of all submitted materials	• One (1) flash drive or CD in .JPEG, .PDF format	x
Public Participation Report	• One (1) Copy	X
Application, Signature Pages, Disclosure Form	• One (1) Copy each	X
Written Legal Description	• One (1) 8 ½" x 11" Legal Description	X
Boundary Survey and Proposed Site Plan (See Page 9 for Requirements)	 One (1) Full-Size (24" x 36") Copies of each One (1) 8 ½" x 11" or 11x17 Site Plan of each 	X
Building Elevations (renderings or architectural drawings to show compliance with code)	• One (1) Copy	X
Letter of Intent	• One (1) Copy	X
Analysis of Standards/Criteria (See page 5)	• One (1) Copy	X
Environmental Site Analysis Form	• One (1) Copy	X
Trip Generation Letter (ITE Trip Generation Manual)	• One (1) Copy	X
THE FOLLOWING	ITEMS MAY BE REQUIRED	
Traffic Impact Study (See Sec. 46-1309)	• One (1) Copy	
Development of Regional Impact Review Form	• Three (3) Copies	
Environmental Impact Report	• One (1) Copy	
Noise Study Report	• One (1) Copy	
Meeting with GDOT if impact to I-285 Eastside Express Lanes	• One (1) Copy	
Other items required per the Zoning Ordinance	One (1) Copy	
LAND USE PE	TITION FEE SCHEDULE	
Residential Rezoning	\$500	
Multifamily/Non-Residential Rezoning	\$750	
Special Land Use Permit	\$400	
Comprehensive Plan Amendment	\$1000	
Modification	\$250	ECEIVED
Variance (includes Concurrent Variance)	6200	OF <u>TU</u> CK
Public Notice Sign Fee	\$80 (per required sign)	

04/19/2022





April 11, 2022

Henry A. Bailey 404-504-5446 hbailey@mmmlaw.com www.mmmlaw.com

City of Tucker Planning and Zoning 1975 Lakeside Parkway, Suite 350 Tucker, Georgia 30084

RE: Letter of intent for the Modification of Conditions at 2245 Northlake Parkway, Tucker Georgia (the "<u>Property</u>").

To Whom it May Concern:

This application seeks approval of a modification of conditions request to relocate the visitor parking for the townhome development from its current location to the parking garage on the adjacent office parcel. Pursuant to the pre-application meeting held on March 2, 2022, this change in conditions request requires a modification to the originally approved zoning in O2021-05-08, a copy of which is enclosed herein. Aside from the proposed modification to Conditions #2 and #8 no other conditions will be modified. Under the existing zoning, Condition #2 references the originally approved site plan. This request updates that condition to reference the site plan enclosed herein. Condition #8 requires the designated visitor parking spaces to be located at the southeast corner of the Property, which will now be the proposed location of a fire and emergency access lane to accommodate the adaptive reuse of the office parcel at 2247 Northlake Parkway as shown on the enclosed site plan. This allows for cohesion and circuity of travel between the Property and the adjacent office parcel.

Very truly yours,

Henry A. Bailey, Jr.

RECEIVED CITY OF TUCKER

04/19/2022

ANALYSIS OF STANDARDS/CRITERIA

ZONING MAP AMENDMENT CRITERIA

Section 46-1560 of the City of Tucker Zoning Ordinance lists standards and factors that are found to be relevant to the exercise of the city's zoning powers and shall govern the review of all proposed amendments to the Official Zoning Map. The applicant shall write a detailed written analysis of each standard and factor as it relates to their proposed project.

COMPREHENSIVE PLAN MAP AMENDMENT CRITERIA

Section Sec. 46-1559 of the City of Tucker Zoning Ordinance lists standards and factors that are found to be relevant for evaluating applications for amendments to the comprehensive plan map and shall govern the review of all proposed amendments to the comprehensive plan map. The applicant shall write a detailed written analysis of each standard and factor as it relates to their proposed project.

SPECIAL LAND USE PERMIT CRITERIA

Section 46-1594 and 46-1595 of the City of Tucker Zoning Ordinance lists specific criteria that shall be considered by the planning and zoning department, the planning commission, and the mayor and city council in evaluating and deciding any application for a special land use permit. No application for a special land use permit shall be granted by the mayor and city council unless satisfactory provisions and arrangements have been made concerning each of the following factors, all of which are applicable to each application, and the application is in compliance with all applicable regulations in Article 4. The applicant shall write a detailed written analysis of criteria as it relates to their proposed project.

CONCURRENT VARIANCE CRITERIA

Section 46-1633 of the City of Tucker Zoning Ordinance lists specific criteria the board shall use in determining whether or not to grant a variance. The applicant shall provide a written analysis of how the request complies with this criteria, if they are requesting a concurrent variance.

RECEIVED CITY OF TUCKER

04/19/2022

LAND USE PETITION APPLICATION - REVISED DECEMBER 2021

RZ-22-0002

ENVIRONMENTAL SITE ANALYSIS FORM

Analyze the impact of the proposed rezoning and provide a written point-by-point response to Points 1 through 3:

1. <u>CONFORMANCE WITH THE COMPREHENSIVE PLAN</u>. Describe the proposed project and the existing environmental conditions on the site. Describe adjacent properties. Include a site plan that depicts the proposed project.

Describe how the project conforms to the Comprehensive Land Use Plan. Include the portion of the Comprehensive Plan Land Use Map which supports the project's conformity to the Plan. Evaluate the proposed project with respect to the land use suggestion of the Comprehensive Plan as well as any pertinent Plan policies.

- 2. <u>ENVIRONMENTAL IMPACTS OF THE PROPOSED PROJECT</u>. For each environmental site feature listed below, indicate the presence or absence of that feature on the property. Describe how the proposed project may encroach or adversely affect an environmental site feature. Information on environmental site features may be obtained from the indicated source(s).
 - a. Wetlands
 - U. S. Fish and Wildlife Service, National Wetlands Inventory (<u>http://wetlands.fws.gov/downloads.htm</u>)
 - Georgia Geologic Survey (404-656-3214)
 - Field observation and subsequent wetlands delineation/survey if applicable
 - b. Floodplain
 - Federal Emergency Management Agency (<u>http://www.fema.org</u>)
 - Field observation and verification
 - c. Streams/stream buffers
 - Field observation and verification
 - d. Slopes exceeding 25 percent over a 10-foot rise in elevation
 - United States Geologic Survey Topographic Quadrangle Map
 - Field observation and verification
 - e. Vegetation
 - United States Department of Agriculture, Nature Resource Conservation Service
 - Field observation
 - f. Wildlife Species (including fish)
 - United States Fish and Wildlife Service
 - Georgia Department of Natural Services, Wildlife Resources Division, Natural Heritage Program
 - Field observation
 - g. Archeological/Historical Sites
 - Historic Resources Survey
 - Georgia Department of Natural Resources, Historic Preservation Division
 - Field observation and verification

RECEIVED CITY OF TUCKER

04/19/2022

LAND USE PETITION APPLICATION - REVISED DECEMBER 2021

RZ-22-0002

ENVIRONMENTAL SITE ANALYSIS FORM (CONTINUED)

- 3. **PROJECT IMPLEMENTATION MEASURES**. Describe how the project implements each of the measures listed below as applicable. Indicate specific implementation measures required to protect environmental site feature(s) that may be impacted.
 - a. Protection of environmentally sensitive areas, i.e., floodplain, slopes exceeding 25 percent, river corridors.
 - b. Protection of water quality
 - c. Minimization of negative impacts on existing infrastructure
 - d. Minimization on archeological/historically significant areas
 - e. Minimization of negative impacts on environmentally stressed communities where environmentally stressed communities are defined as communities exposed to a minimum of two environmentally adverse conditions resulting from public and private municipal (e.g., solid waste and wastewater treatment facilities, utilities, airports, and railroads) and industrial (e.g., landfills, quarries and manufacturing facilities) uses.
 - f. Creation and preservation of green space and open space
 - g. Protection of citizens from the negative impacts of noise and lighting
 - h. Protection of parks and recreational green space
 - i. Minimization of impacts to wildlife habitats

RECEIVED CITY OF TUCKER

04/19/2022

LAND USE PETITION APPLICATION - REVISED DECEMBER 2021

RZ-22-0002

DISCLOSURE REPORT FORM

WITHIN THE (2) YEARS IMMEDIATELY PRECEDING THE FILING OF THIS ZONING PETITION HAVE YOU, AS THE APPLICANT OR OPPONENT FOR THE REZONING PETITION, OR AN ATTORNEY OR AGENT OF THE APPLICANT OR OPPONENT FOR THE REZONING PETITION, MADE ANY CAMPAIGN CONTRIBUTIONS AGGREGATING \$250.00 OR MORE OR MADE GIFTS HAVING AN AGGREGATE VALUE OF \$250.00 TO THE MAYOR OR ANY MEMBER OF THE CITY COUNCIL.

CIRCLE ONE:	
--------------------	--

YES (if YES, complete points 1 through 4);

(if NO, complete only point 4)

1. **CIRCLE ONE:** Party to Petition (If party to petition, complete sections 2, 3 and 4 below)

In Opposition to Petition (If in opposition, proceed to sections 3 and 4 below)

2. List all individuals or business entities which have an ownership interest in the property which is the subject of this rezoning petition:

1.	5.
2.	6.
3.	7.
4.	8.

3. CAMPAIGN CONTRIBUTIONS:

Name of Government Official	Total Dollar Amount	Date of Contribution	Enumeration and Description of Gift Valued at \$250.00 or more

4.

The undersigned acknowledges that this disclosure is made in accordance with the Official Code of Georgia, Section 36-67A-1 et. seq. Conflict of interest in zoning actions, and that the information set forth herein is true to the undersigned's best knowledge, information and belief.

Name (print) SDM Northlake, LLC, Steven Martin, Manager		RECEIVED
Signature:	_ Date: _	4 5 22 04/19/2022

DISCLOSURE REPORT FORM

WITHIN THE (2) YEARS IMMEDIATELY PRECEDING THE FILING OF THIS ZONING PETITION HAVE YOU, AS THE APPLICANT OR OPPONENT FOR THE REZONING PETITION, OR AN ATTORNEY OR AGENT OF THE APPLICANT OR OPPONENT FOR THE REZONING PETITION, MADE ANY CAMPAIGN CONTRIBUTIONS AGGREGATING \$250.00 OR MORE OR MADE GIFTS HAVING AN AGGREGATE VALUE OF \$250.00 TO THE MAYOR OR ANY MEMBER OF THE CITY COUNCIL.

CIRCLE ONE:

YES (If YES, complete points 1 through 4);

NO (If NO, complete only point 4)

1. CIRCLE ONE: Party to Petition (If party to petition, complete sections 2, 3 and 4 below)

In Opposition to Petition (If in opposition, proceed to sections 3 and 4 below)

2. List all individuals or business entities which have an ownership interest in the property which is the subject of this rezoning petition:

1.	5.	
2.	6.	
3.	7,	
4.	8.	

3. CAMPAIGN CONTRIBUTIONS:

Name of Government Official	Total Dollar Amount	Date of Contribution	Enumeration and Description of Gift Valued at \$250.00 or more

4. The undersigned acknowledges that this disclosure is made in accordance with the Official Code of Georgia, Section 36-67A-1 et. seq. Conflict of interest in zoning actions, and that the information set forth herein is true to the undersigned's best knowledge, Information and belief.

Name (print) Morris, Manning & Martin, LLP		
(AA)	11,122	RECEIVED
Signature:	Date: <u>4.11.22</u>	<u>CITY</u> OF TUCKER
01 10	10	
		04/19/2022
		• ., • •, _ •

LAND USE PETITION APPLICATION - REVISED DECEMBER 2021

PLANNING & ZONING DEPARTMENT

SITE PLAN CHECKLIST

All items must be included on the Site Plan; separate Site Plans may be necessary to address all items

- 1. Key and/or legend and site location map with North arrow
- 2. Boundary survey of subject property which includes dimensions along property lines that match the metes and bounds of the property's written legal description and clearly indicates the point of beginning
- 3. Acreage of subject property
- 4. Location of land lot lines and identification of land lots
- 5. Existing, proposed new dedicated and future reserved rights-of-way of all streets, roads, and railroads adjacent to and on the subject property
- 6. Proposed streets on the subject site
- 7. Posted speed limits on all adjoining roads
- 8. Current zoning of the subject site and adjoining property
- 9. Existing buildings with square footages and heights (stories), wells, driveways, fences, cell towers, and any other structures or improvements on the subject property
- 10. Existing buildings with square footages and heights (stories), wells, driveways, fences, cell towers, and any other structures or improvement or adjacent properties within 400 feet of the subject site based on the City's aerial photography or an acceptable substitute as approved by the Director
- 11. Location of proposed buildings (except single family residential lots) with total square footage
- 12. Layout and minimum lot size of proposed single family residential lots
- 13. Topography (surveyed or City) on subject site and adjacent property within 200 feet as required to assess runoff effects
- 14. Location of overhead and underground electrical and pipeline transmission/conveyance lines
- 15. Required and/or proposed setbacks
- 16. 100 year flood plain horizontal limits and flood zone designations as shown on survey or FEMA FIRM maps
- 17. Required landscape strips, undisturbed buffers, and any other natural areas as required or proposed
- 18. Required and proposed parking spaces; Loading and unloading facilities
- 19. Lakes, streams, and waters on the state and associated buffers
- 20. Proposed stormwater management facilities
- 21. Community wastewater facilities including preliminary areas reserved for septic drain fields and points of access
- 22. Availability of water system and sanitary sewer system
- 23. Tree lines, woodlands and open fields on subject site
- 24. Entrance site distance profile assuming the driver's eye at a height of 3.5 feet
- 25. Wetlands shown on the County's GIS maps or survey.
- 26. Mail kiosk location.

RECEIVED CITY OF TUCKER

04/19/2022

PLANNING & ZONING DEPARTMENT

LAND USE PETITION APPLICATION - REVISED DECEMBER 2021

LAND USE PETITION CALENDAR

*Application Deadline	Planning Commission	M&CC 1 st Read	M&CC 2 nd Read
12/13/2021	1/20/2022	2/15/2022	3/14/2022
1/10/2022	2/17/2022	3/14/2022	4/11/2022
2/14/2022	3/17/2022	4/11/2022	5/9/2022
3/14/2022	4/21/2022	5/9/2022	6/13/2022
4/11/2022	5/19/2022	6/13/2022	7/11/2022
5/9/2022	6/16/2022	7/11/2022	8/8/2022
6/13/2022	7/21/2022	8/8/2022	9/12/2022
7/11/2022	8/18/2022	9/12/2022	10/10/2022
8/8/2022	9/15/2022	10/10/2022	11/14/2022
9/12/2022	10/20/2022	11/14/2022	12/12/2022
10/10/2022	11/17/2022	12/12/2022	TBD
11/14/2022	12/15/2022	TBD	TBD
12/12/2022	TBD	TBD	TBD

*Incomplete applications will not be accepted.

PUBLIC PARTICIPATION PLAN AND REPORT

See separate document.

PUBLIC NOTICE REQUIREMENTS

Sec. 46-1526 details the public notice requirements for land use petitions, which include public notice sign(s), advertisement in The Champion newspaper, and written notice to everyone within 500'.

- The applicant is responsible for posting the public notice sign(s). City of Tucker Staff will order the signs(s) and provide the required timeframe for posting.
- The City of Tucker is responsible for placing the legal ad in The Champion newspaper
- The City of Tucker is responsible for mailing the written notification to surrounding property owners.

PROPERTY COMPLIANCE

All Occupational Tax payments must be paid in-full and any and all outstanding code violations on the property must be rectified prior to the public hearing.

RECEIVED

CITY OF TUCKER

04/19/2022

AN ORDINANCE TO AMEND THE OFFICIAL ZONING MAP FROM NL-2 TO NL-4 (RZ-21-0001) IN LAND LOT 210 OF THE 18th DISTRICT TO ALLOW FOR EIGHTY SINGLE FAMILY ATTACHED DWELLINGS.

- **WHEREAS:** Notice to the public regarding said rezoning have been duly published in The Champion, the Official News Organ of Tucker; and
- **WHEREAS:** A Public Hearing was held by the Mayor and City Council of Tucker on May 10, 2021 and June 14, 2021;
- WHEREAS: The Mayor and City Council is the governing authority for the City of Tucker;
- **WHEREAS:** The Mayor and City Council has reviewed the rezoning and concurrent variance requests based on the criteria found in Section 46-1560 and Section 46-1633 of the Zoning Ordinance of the City of Tucker;

NOW THEREFORE, the Mayor and City Council of the City of Tucker while in Regular Session on June 14, 2021 hereby ordains and approves Rezoning 21-0001 to allow for eighty single family attached dwellings, subject to the following conditions:

- 1. Use of the subject property shall be limited to a 80-unit rental townhome development.
- 2. The property should be developed in general conformance with the site plan submitted on May 7, 2021 to the Planning and Zoning Department, with revisions to meet these conditions.
- 3. A landscape plan for the pocket parks shall be submitted for review and approval by the Planning and Zoning Director.
- 4. The maximum lot coverage on the overall site shall be increased to 52% (CV-21-0001)
- 5. The minimum lease term shall not be shorter than 6 months.
- 6. The owner/property manager shall have an office in a model unit on the site during the development process. The owner/property manager shall have operations and maintenance personnel assigned to the community and will provide their contact information (24 hours per day/ 7 days per week) to all residents and to local authorities.
- 7. A mail kiosk and two parking spaces shall be provided on site.
- 8. The 23 surface parking spaces at the southeast corner shall be reserved for guest parking for the townhome development and office development. Signage shall be provided that designates these spaces as guest parking for both uses.

RECEIVED CITY OF TUCKER

9. Each unit shall provide a two-car garage.

Page 1 of 3

04/19/2022

RZ-22-0002

- 10. Architectural detailing on townhouses shall meet Article 3 and Article 5 (when applicable) of the Zoning Ordinance.
- 11. Each townhome shall have a defined walkway and/or porch/stoop from the sidewalk to the front doors.
- 12. No units shall encroach into any storm drain or sanitary sewer easements.
- 13. Driveways shall be a minimum of twenty feet (20') from the alley back of curb to the face of structure to accommodate the off-street parking of vehicles.
- 14. The private alley shall be constructed per the City of Tucker Development Regulation, including width, pavement design, and curb.
- 15. The private alleys shall be signed and striped as a No Parking zone.
- 16. The detention pond shall be located on a separate lot of record.
- 17. The development of the property is contingent on approval from DeKalb County Department of Watershed Management.
- 18. The develop shall be limited to two (2) full access driveways on Northlake Parkway. The southern driveway shall align with the existing traffic signal at Northlake Parkway / Northlake Center Drive. Curb cut locations are subject the sight distance requirements and the approval of the City Engineer.
- 19. Owner/Developer shall maintain efficient operation of the existing traffic signal as required by the City Engineer, at no cost to the City of Tucker.
- 20. Owner/Developer shall construct a ten foot (10') wide concrete trail and 5' landscape strip along the entire frontage of Northlake Parkway / Northlake Center Drive. Alternative layouts to preserve the existing oak trees along Northlake Parkway may be authorized so long as the trail is ten feet (10') along the entire length of the frontage. These alternatives shall be reviewed at the land disturbance permitting stage, subject to the review and approval of the Planning and Zoning Director.
- 21. Owner/Developer shall dedicate at no cost to the City of Tucker such additional right-of-way as required to have a minimum of two feet (2') from the back of the future trail.
- 22. Owner/Developer shall install a bus shelter at or close to the existing bus pad on Northlake Parkway. Said shelter shall comply with MARTA specifications and may be located within the landscape strip required in condition #20 above. Regardless of the location of the bus shelter, any required setbacks will be measured from the dedication required by condition #21 above. Final location of bus shelter shall be subject to the review and approval of MARTA and the Planning and Zoning Director.
- 23. Internal dead-end streets greater than one hundred-fifty feet (150') must provide a cul de sac or turnaround, subject to the approval of the City Engineer and DeKalb County Fire Department.
- 24. Owner/Developer shall install a five foot (5') wide sidewalk along one side of all internal streets.
- 25. Owner/Developer shall provide stormwater management in compliance with Tucker's Post Construction Stormwater Management Ordinance. RECEIVED
- 26. Owner/Developer shall comply with Section 14-39 of the City of Tucker Code of Ordinances concerning tree protection and replacement. A minimum tree density of fifteen (15) units/acre shall be 9/2022

RZ-22-0002

required. Any specimen trees removed during the redevelopment shall require additional tree replacement units as required in the ordinance.

- 27. The \$8,500 that was placed into the tree bank prior to making application shall be remitted back to the applicant to use for new tree plantings on the subject site.
- 28. Architectural detailing on townhouses shall include:
 - The front and rear elevations shall vary from unit to unit to avoide a monotone style a. and/or color palette.
 - b. Rear and side windows shall be trimmed similar to the front windows.
 - c. If units contain cantilevered balconies on the rear, they shall be painted or stained in a color that is complimentary to the individual unit colors and shall not be left as unfinished wood nor stained to appear as natural wood.
 - d. The units shall have an 8" or greater frieze board (top of wall, abutting the soffit) to accentuate the trim details.
 - e. Windows shall be a color to match the color palette of the surrounding townhome veneer (for example: not white windows in a brown colored unit).
 - Architectural detailing shall occue consistently on all facades. f.
 - The rear elevation of each set of townhome units shall have at least two distinguishing g. features which shall include, but are not limited to, enclosed sunrooms, enclosed porches, rear entry door overhangs with decorative brackets, metal decorative railings, and brick privacy walls.

29. Owner/Developer shall install a 6-foot-high fence along the north property line that complies with the standards of Section 46-1340.

So effective this 14th day of June 2021.

Approved by

Frank Auman, Mayor

Attest Bonnie Warne, City Clerk



SEAL

RECEIVED CITY OF TUCKER

04/19/2022

Page 3 of 3

RZ-22-0002

MODIFICATION JUSTIFICATION

2245 Northlake Parkway

1. Whether the zoning proposal is in conformity with the policy and intent of the comprehensive plan.

The zoning proposal is in conformity with the policy and intent of the comprehensive plan. The property is currently zoned NL-4 with conditions as approved on June 14, 2021 in Ordinance No. O2021-05-08. The request by this application is to revise Condition #8 to allow visitor parking to be located in the parking garage as opposed to the surface lot on the adjacent parcel at 2247 Northlake Parkway that is the subject of an SLUP application being filed simultaneously herewith, which will allow parking and other amenities available for the townhome development on the subject property.

2. Whether the zoning proposal will permit a use that is suitable in view of the use and development of adjacent and nearby property or properties.

The zoning proposal requests only to change Condition #8 as stated above. Nothing else about the property or the development is being revised or otherwise modified. To accommodate the adaptive reuse of the adjacent office building, the visitor parking needs to be moved to the parking garage to accommodate the development of a fire lane in that location. This request does not change the previously approved use and is suitable in view of the adjacent and nearby properties.

3. Whether the property to be affected by the zoning proposal has a reasonable economic use as currently zoned.

The property has a reasonable economic use as currently zoned and there are no changes being proposed to the current zoning. Only a change to the existing conditions of approval is proposed to allow movement of the visitor parking to the parking deck on the adjacent office parcel.

4. Whether the zoning proposal will adversely affect the existing use or usability of adjacent or nearby property or properties.

The proposal to modify Condition #8 will not adversely affect the existing uses or usability of the adjacent or nearby properties.

5. Whether there are other existing or changing conditions affecting the use and development of the property which give supporting grounds for either approval or disapproval of the zoning proposal.

The proposed adaptive reuse of the adjacent office building directly affects the development of the subject property and allows for a more cohesive development between the two parcels. As such, the proposed modification to Condition #8 to allow visitor parking to be moved to the parking garage is aligned with this cohesion and allows the fire lane to be located where the visitor parking was originally approved. Once completed, the residents and visitors of the subject property will have access to the features and amenities of the rear office parcel.

04/19/2022

PLANNING & ZONING DEPARTMENT

6. Whether the zoning proposal will adversely affect historic buildings, sites, districts, or archaeological resources.

The zoning proposal will not adversely affect any historic buildings, sites, districts or archaeological resources.

7. Whether the zoning proposal will result in a use which will or could cause an excessive or burdensome use of existing streets, transportation facilities, utilities, or schools.

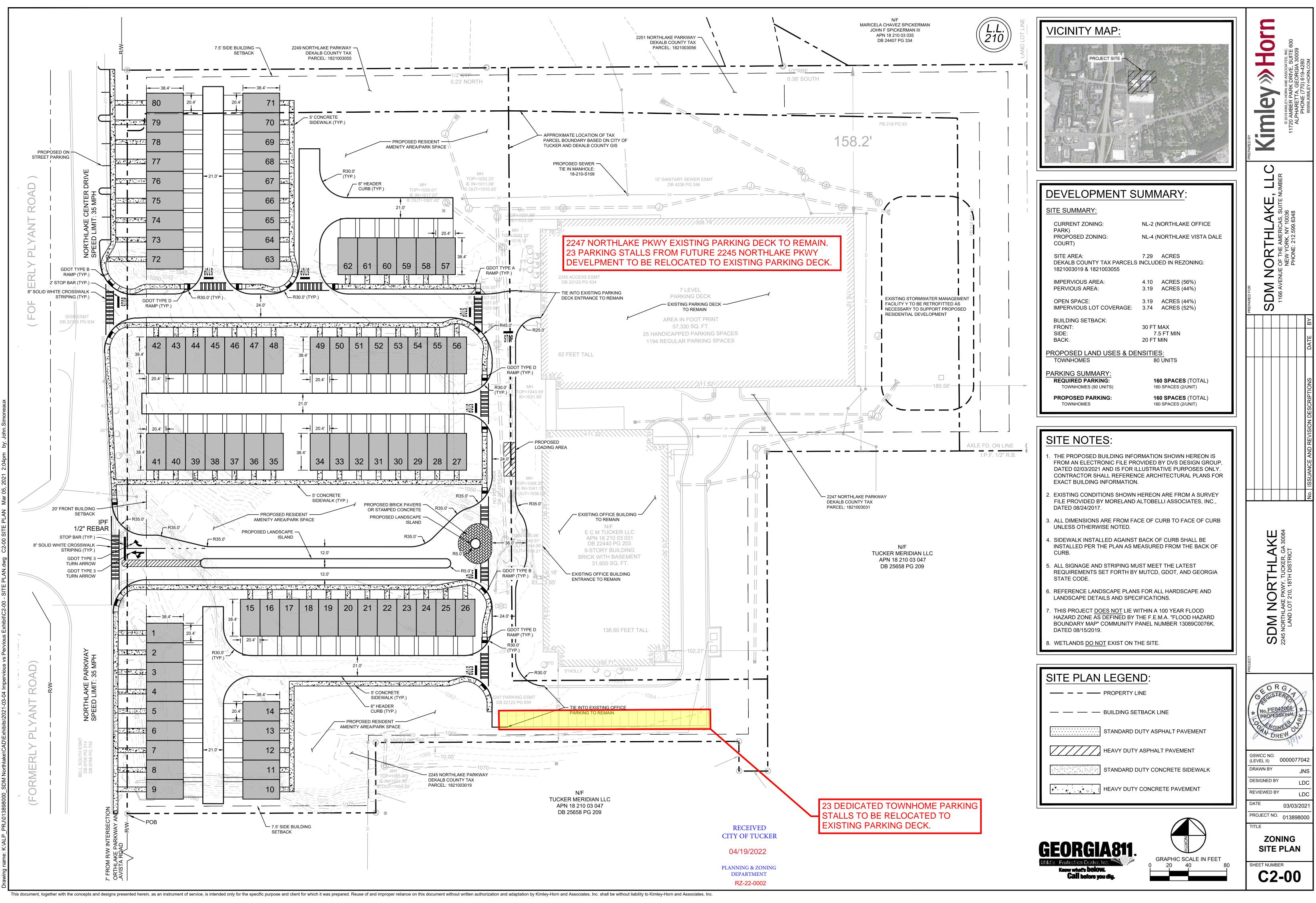
The proposed change of conditions does not impact the prior approved zoning on this property as it relates to this criteria.

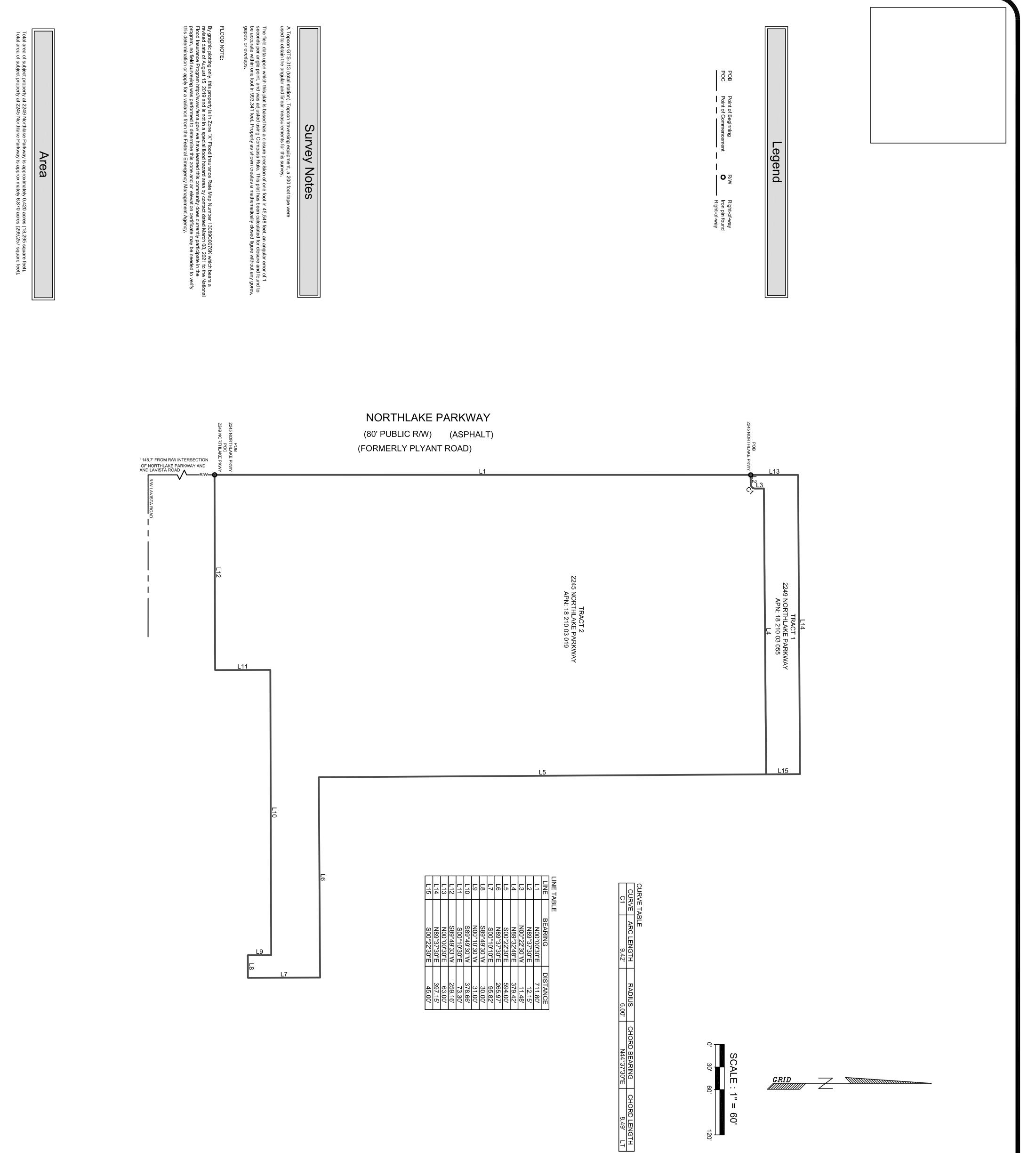
8. Whether the zoning proposal adversely impacts the environment or surrounding natural resources.

The zoning proposal does not adversely impact the environment or surrounding natural resources.

RECEIVED CITY OF TUCKER

04/19/2022







60' 120'

Vicinity Map Northlake Pkwy SITE Dri ke ଳି ଠୁ đ

RECEIVED CITY OF TUCKER

PLANNING & ZONING DEPARTMENT

04/19/2022

LEGAL DESCRIPTION

Tract 1

All that tract or parcel of land lying and being in Land Lot 210 of the 18th District, of DeKalb County, Georgia and being more particularly described as follows:

Beginning at a point on the eastern right-of-way line of Northlake Parkway (80-foot right-of way), said PK nail located a distance of 1,860.50 feet, as measured northeasterly along said right-of-way line of Northlake Parkway, and following the curvature thereof, from the intersection of the eastern right-of-way line of Northlake Parkway with the northerly right-of-way line of LaVista Road (also known as State Route 236) (right-of-way width varies); thence, proceed North 00 degrees 00 minutes 30 seconds East for a distance of 63.00 feet to a point; thence North 89 degrees 37 minutes 30 seconds East for a distance of 397.15 feet to a point; thence South 00 degrees 22 minutes 30 seconds East for a distance of 45.00 feet to a point; thence South 89 degrees 32 minutes 48 seconds West for a distance of 379.42 feet to a point; thence South 89 degrees 30 seconds East for a distance of 11.48 feet to a point; thence along a curve to the right having a radius of 6.00 feet and an arc length of 9.42 feet, said arc being subtended by a chord with a bearing of South 44 degrees 37 minutes 30 seconds West for a distance of 12.15 feet to a point; thence South 89 degrees 37 minutes 30 seconds West for a distance of 12.15 feet to a point and The True Point of Beginning.

Containing within said bounds 0.420 acres (18,295 square feet) more or less.

Tract 2

All that tract or parcel of land lying and being in Land Lot 210 of the 18th District, of DeKalb County, Georgia and being more particularly described as follows:

Beginning at a PK nail found on the eastern right-of-way line of Northlake Parkway (80-foot right-of way), said PK nail located a distance of 1,148.70 feet, as measured northeasterly along said right-of-way line of Northlake Parkway, and following the curvature thereof, from the intersection of the eastern right-of-way line of Northlake Parkway with the northerly right-of-way line of LaVista Road (also known as State Route 236) (right-of-way width varies); thence, proceed North 00 degrees 00 minutes 30 seconds East for a distance of 711.80 feet to a point; thence North 89 degrees 37 minutes 30 seconds East for a distance of 12.15 feet to a point; thence along a curve to the left having a radius of 6.00 feet and an arc length of 9.42 feet, said arc being subtended by a chord with a bearing of North 44 degrees 37 minutes 30 seconds East and a length of 8.49 feet, to a point; thence North 00 degrees 22 minutes 30 seconds West for a distance of 11.48 feet to a point; thence North 89 degrees 32 minutes 48 seconds East for a distance of 379.42 feet to a point; thence South 00 degrees 22 minutes 30 seconds East for a distance of 594.00 feet to a point; thence North 89 degrees 37 minutes 30 seconds East for a distance of 265.97 feet to a point; thence South 00 degrees 10 minutes 10 seconds East for a distance of 95.82 feet to a point; thence South 89 degrees 49 minutes 30 seconds West for a distance of 30.00 feet to a point; RECEIVED thence North 00 degrees 10 minutes 30 seconds West for a distance of 31.00 feet to a point; thence CITY, QF TUCKER South 89 degrees 49 minutes 30 seconds West for a distance of 378.66 feet to a point; thence South 00

04/19/2022

PLANNING & ZONING DEPARTMENT RZ-22-0002 degrees 10 minutes 30 seconds East for a distance of 73.30 feet to a point; thence South 89 degrees 49 minutes 33 seconds West for a distance of 259.16 feet to a point and The True Point of Beginning.

Containing within said bounds 6.870 acres (299,257 square feet) more or less.

RECEIVED CITY OF TUCKER

04/19/2022

PLANNING & ZONING DEPARTMENT

Kimley *Whorn*

MEMORANDUM

To: Adam Lorry, SDM Northlake, LLC

- From: John D. Walker, P.E., PTOE, *Kimley-Horn and Associates, Inc.* Harrison Forder, E.I. (AL), *Kimley-Horn and Associates, Inc.*
- Date: February 19, 2021
- RE: Northlake Parkway Development City of Tucker, Georgia Trip Generation Comparison

Kimley-Horn is pleased to provide this memorandum regarding the project trip generation for the proposed *Northlake Parkway* development in the City of Tucker, Georgia.

PROJECT OVERVIEW

The *Northlake Parkway* development is a proposed residential development on an approximately 13.54-acre site located east of Northlake Parkway, which is to the east of Interstate 285 at the Northlake Parkway interchange in the City of Tucker, Georgia. Please see **Figure 1** for an aerial of the site.

The site currently consists of an approximately 148,000 square foot (SF) office building which will be demolished. As currently envisioned, *Northlake Parkway* development will consist of 80 townhomes. The trip generation comparison will be based on the following scenarios:

- 1. Current Land Use (148,000 SF General Office Building)
- 2. Proposed Land Use (80 townhomes)

The purpose of this memorandum is to compare the trip generation potential of the current land use versus the proposed land use.

TRIP GENERATION

Project traffic, for the purposes of this evaluation, is defined as the vehicle trips expected to be generated by the proposed development. Anticipated trip generation for the *Northlake Parkway* development was calculated using rates and equations contained in the Institute of Transportation Engineers' (ITE) *Trip Generation Manual, 10th Edition, 2017.*

04/19/2022

770 619 4280 G & ZONING DEPARTMENT RZ-22-0002

Mr. Adam Lorry, February 19, 2021, Page 2

	Table 1: Trip Generation (Gross Trips)										
Landlia	ITE	Demoiter	Daily Traffic		AM Peak			PM Peak Hour			
Land Use	Code	Density	Total	Enter	Exit	Total	Enter	Exit	Total	Enter	Exit
Current Land Use											
General office Building	710	148,000 SF	1,552	776	776	166	143	23	165	26	139
Proposed Land Use											
Multi-Family Housing (Low Rise)	220	80 Units	564	282	282	39	9	30	48	30	18
Difference in Gross Project Trips			-988	-494	-494	-127	-134	+7	-117	+4	-121
% Difference	in Gross P	roject Trips	-63.7%	-63.7%	-63.7%	-76.5%	-93.7%	+30.4%	-70.9%	+15.4%	-87.1%

The density and the anticipated project trip generation are summarized in **Table 1**.

Based on **Table 1**, the proposed *Northlake Parkway* development is projected to generate approximately 988 fewer total daily trips (494 in; 494 out), 127 fewer AM peak hour trips, and 117 fewer PM peak hour trips. The proposed *Northlake Parkway* development will generate approximately 63.7% fewer gross daily trips, approximately 76.5% fewer AM peak hour trips, and approximately 70.9% fewer PM peak hour trips than what is currently constructed on the site.

We hope this information is helpful. If you have any questions concerning this letter or need additional information, please do not hesitate to contact me.

Sincerely, KIMLEY-HORN AND ASSOCIATES, INC.

John Ohalker

John D. Walker, P.E., PTOE Senior Vice President/Senior Associate

Attachments:

- 1. Site Aerial
- 2. Trip Generation Analysis

Harrison D. F.L

Harrison Forder, E.I. (AL) Project Analyst

RECEIVED CITY OF TUCKER

04/19/2022

PLANNING & ZONING DEPARTMENT RZ-22-0002

K:\ALP_PRJ\013898000_SDM Northlake\ENG\Traffic\Memo\2021-02-18_Northlake Trip Gen Memo.docx

kimley-horn.com 11720 Amber Park Drive, Suite 600, Cartersville, GA 30009

770 619 4280



Northlake Parkway Trip Generation Memo

Site Aerial

Attachment 1

Trip Generation Analysis (10th Ed. with 2nd Edition Handbook Daily IC & 3rd Edition AM/PM IC) Northlake Parkway Tucker, GA											
Land Use	Intensity	Daily	AN	I Peak H	our	PN	I Peak H	our			
		Trips	Total	In	Out	Total	In	Out			
Proposed Site Traffic											
710 General Office Building	148,000 s.f.	1,552	166	143	23	165	26	139			
220 Multi-Family Housing (Low-Rise)	80 d.u.	564	39	9	30	48	30	18			
	Difference (Trips) % Difference	988 63.7%	127 76.5%	134 93.7%	-7 -30.4%	117 70.9%	-4 -15.4%	121 87.1%			

04/19/2022

PLANNING & ZONING DEPARTMENT

MEMORANDUM

To: Jillian Japka, SDM Northlake, LLC

From: Harrison Forder, P.E., *Kimley-Horn and Associates, Inc* John D. Walker, P.E., PTOE, *Kimley-Horn and Associates, Inc.*

Date: April 6, 2022

RE: SDM Northlake Multifamily – City of Tucker, Georgia – Trip Generation Comparison

Kimley-Horn is pleased to provide this memorandum regarding the project trip generation for the proposed *SDM Northlake Multifamily* development in the City of Tucker, Georgia.

PROJECT OVERVIEW

The *SDM Northlake Multifamily* development is a proposed conversion of an unoccupied 9-story office building (299,775 SF) to a multifamily residential development located on 5.04 acres at 2247 Northlake Parkway in the City of Tucker, Georgia. Please see **Figure 1** for an aerial of the site. Adjacent to the multifamily development, a separate 80-townhome development (new construction) is proposed.

The trip generation comparison will be based on the following scenarios:

- 1. Existing Office Building (299,775 SF General Office Building)
- 2. Proposed Multifamily Development (200 multifamily residential units)
- 3. Proposed Multifamily Development + Adjacent Townhome Development (200 multifamily residential units + 80 townhomes)

The purpose of this memorandum is to compare the trip generation potential of the current land use versus the proposed land use.

TRIP GENERATION

Project traffic, for the purposes of this evaluation, is defined as the vehicle trips expected to be generated by the proposed development. Anticipated trip generation for the *Northlake Parkway* development was calculated using rates and equations contained in the Institute of Transportation Engineers' (ITE) *Trip Generation Manual, 10th Edition, 2017.*

CITY OF TUCKER

The density and the anticipated project trip generation are summarized in Table 1.

04/19/2022

PLANNING & ZONING DEPARTMENT

kimley-horn.com 11720 Amber Park Drive, Suite 600, Cartersville, GA 30009

770 619 4280

	Table 1: Trip Generation (Gross Trips)											
Landlia	ITE Dunsitu			Daily Traffic			AM Peak			PM Peak Hour		
Land Use	Code	Density	Total	Enter	Exit	Total	Enter	Exit	Total	Enter	Exit	
			Scen	ario 1 – E	Existing C	Office Bui	ilding					
General Office Building	710	299,775 SF	3,078	1,539	1,539	308	265	43	323	52	271	
	Scenario 2 – Proposed Multifamily Development											
Multi-Family Housing (Mid-Rise)	221	200 Units	1,088	544	544	68	18	50	86	52	34	
Difference in Gross Project Trips			-1,990	-995	-995	-240	-247	+7	-237	0	-237	
% Difference in Gross Project Trips			-65%	-65%	-65%	-78%	-93%	+16%	-73%	0%	-87%	
	Scenario 3 – Proposed Multifamily Development + Adjacent Townhome Development											
Multi-Family Housing (Low-Rise)	220	80 Units	564	282	282	39	9	30	48	30	18	
Multi-Family Housing (Mid-Rise)	221	200 Units	1,088	544	544	68	18	50	86	52	34	
Total Gross Trips		1,652	826	826	107	27	80	134	82	52		
Difference in Gross Project Trips			-1,426	-713	-713	-201	-238	+37	-189	+30	-219	
% Difference	in Gross P	Project Trips	-46%	-46%	-46%	-65%	-90%	+86%	-59%	+58%	-80%	

Based on **Table 1**, the proposed *SDM Northlake Multifamily* development is projected to generate approximately 1,990 fewer total daily trips (995 in; 995 out), 240 fewer AM peak hour trips, and 237 fewer PM peak hour trips than the trip generation potential of the existing 9-story office building. The proposed *SDM Northlake Multifamily* and adjacent townhome development together are projected to generate approximately 1,426 fewer total daily trips (713 in; 713 out), 201 fewer AM peak hour trips, and 189 fewer PM peak hour trips than the trip generation potential of the existing 9-story office building.

RECEIVED CITY OF TUCKER

04/19/2022

PLANNING & ZONING DEPARTMENT

K:\ALP_TPTO\013898001_2247 Northlake Multifamily TIA - Tucker - March 2022\Trip Gen Compare Memo\2022-04-06_SDM Northlake Trip Gen Memo.docx

Jillian Japka, April 6, 2022, Page 3

We hope this information is helpful. If you have any questions concerning this letter or need additional information, please do not hesitate to contact me.

Sincerely, KIMLEY-HORN AND ASSOCIATES, INC.

John Di alker

John D. Walker, P.E., PTOE Senior Vice President/Senior Associate

Harrison D. F.

Harrison Forder, P.E. Project Engineer

Attachments:

- 1. Site Aerial
- 2. Trip Generation Analysis

RECEIVED CITY OF TUCKER

04/19/2022

PLANNING & ZONING DEPARTMENT

K:\ALP_TPTO\013898001_2247 Northlake Multifamily TIA - Tucker - March 2022\Trip Gen Compare Memo\2022-04-06_SDM Northlake Trip Gen Memo.docx

770 619 4280



SDM Northlake Multifamily Trip Generation Memorandum

Site Aerial

Figure 1

Trip Generation Analysis (10th Ed. with 2nd Edition Handbook Daily IC & 3rd Edition AM/PM IC) SDM Northlake Multifamily Site - Scenario 1 - Existing Office City of Tucker, GA										
Land Use	Intensity	Daily	AM	I Peak H	our	PM	I Peak H	our		
		Trips	Total	In	Out	Total	In	Out		
Proposed Site Traffic 710 General Office Building	299,775 s.f.	3,078	308	265	43	323	52	271		
Gross Trips		3,078	308	265	43	323	52	271		

04/19/2022

Trip Generation Analysis (10th Ed. with <i>2nd Edition Handbook</i> Daily IC & <i>3rd Edition</i> AM/PM IC) SDM Northlake Multifamily Site - Scenario 2 - Proposed Multifamily City of Tucker, GA										
Land Use	Intensity	Daily	AM	I Peak H	our	PM	[Peak H	our		
		Trips	Total	In	Out	Total	In	Out		
Proposed Site Traffic 221 Multi-Family Housing (Mid-Rise)	200 d.u.	1,088	68	18	50	86	52	34		
Gross Trips		1,088	68	18	50	86	52	34		

04/19/2022

Trip Generation Analysis (10th Ed. with <i>2nd Edition Handbook</i> Daily IC & <i>3rd Edition</i> AM/PM IC) SDM Northlake Multifamily Site - Scenario 3 - Proposed Multifamily and Townhomes City of Tucker, GA										
Land Use	Intensity	Daily	AN	I Peak H	our	PM Peak Hour				
		Trips	Total	In	Out	Total	In	Out		
Proposed Site Traffic										
220 Multi-Family Housing (Low-Rise)	80 d.u.	564	39	9	30	48	30	18		
221 Multi-Family Housing (Mid-Rise)	200 d.u.	1,088	68	18	50	86	52	34		
Gross Trips		1,652	107	27	80	134	82	52		

04/19/2022

PLANNING & ZONING DEPARTMENT



March 10, 2022

VIA U.S. MAIL

Dear Neighbors of 2245 & 2247 Northlake Parkway:

I represent SDM Partners, which owns the office buildings located at the above addresses. You may recall that the 2245 parcel, which is the front and older building, was rezoned last year to allow an 80-unit townhome development. That property is included in this discussion because of the need to modify a condition of that approval to relocate visitor parking. Otherwise, that property remains as approved and we expect development on this townhome project to begin this spring.

The other application involves the newer office building which has been vacant for several years. The owner has made constant attempts to lease the building, but, exacerbated by the pandemic, those efforts have not resulted in any tenants. SDM has a partnership with Third & Urban to convert the existing building to allow a total of 216 multifamily units. The building footprint will not change and parking will be accommodated in the existing deck. The area to the rear of the building will not be affected and access will remain solely from Northlake Parkway. Under the existing zoning, the property could contain a total of 148 multifamily units as a matter of right and we will be filing a special use permit with the City to allow the increase to 216 units.

Before we file the application with the City, we need to hold a public participation meeting to discuss this proposal and you are receiving this letter as someone who owns property within 500 feet of the proposed development. That meeting is scheduled for 6 p.m. on Wednesday, March 30, 2022 in the lobby of the 2247 office building. We hope that you will be able to meet with us at that time. To give you more information before we meet, we have included a site plan showing both developments. If you are unable to attend or wish to reach out to us beforehand, please contact Jillian Japka (jillianj@thirdandurban.com). A flyer outlining the land use petition process in the City of Tucker is also included and questions related to City issues can be addressed to info@tuckerga.gov.

Thank you and we look forward to seeing you on March 30th.

Very truly yours,

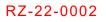
Carl E. Westmoreland

RECEIVED CITY OF TUCKER

04/19/2022

PLANNING & ZONING DEPARTMENT

Carl E. Westmoreland 404-504-7799 cwestmoreland@mmmlaw.com www.mmmlaw.com



SITE PLAN



PARTNERS PARTNERS

DEVELOPMENT SUMMARY

- Current Zoning: NL-2 ٠
- Site Area: 6.17 acres •
- Proposed Use: Adaptive Reuse Multifamily •
- Total Proposed Units: 216 ٠
- Density: 35 units/acre •

RECEIVED **CITY OF TUCKER**

04/19/2022

PLANNING & ZONING DEPARTMENT



NTS

Northlake

03.08.2022



Land Use Petition Process for Rezonings, Special Land Use Permits, and Comprehensive Plan Amendments

 The applicant files an application with the City of Tucker. Deadlines are listed in the Use Petition Application. Staff completes a technical analysis of the application based on the City of Tucker Z Ordinance and Comprehensive Plan. This report includes a staff recommendation. The City holds Public Meetings Planning Commission Staff presentation of the staff report and staff recommendation 	
 Staff completes a technical analysis of the application based on the City of Tucker Z Ordinance and Comprehensive Plan. This report includes a staff recommendation. The City holds Public Meetings Planning Commission 	oning
Planning Commission	
 Public Hearing, which includes the applicant's presentation and a chance for public to speak for or against the application The Planning Commission votes on a recommendation to forward to City Courcil Mayor & City Council – 1st Read Staff presentation of the staff report and staff recommendation Public Hearing, which includes the applicant's presentation and a chance for public to speak for or against the application Mayor & City Council – 2nd Read Staff presentation of the staff report and staff recommendation Public Hearing, which includes the application City Council – 2nd Read City Council can take a vote for final action on the request 	ncil he

Decisions on applications are based on the criteria that is set forth in the zoning ordinance CITY OF TUCKER The criteria is located here: *tuckerga.gov/landusecriteria*

Please note that some applications, such as those that meet the Development of Regional Impact (DR)² Please note that some applications, such as those that meet the Public Hearing. standards, will have additional steps between filing an application and the Public Hearing. PLANNING & ZONING

For information about current land use petitions, including application information and public meeting^{NT} dates, please visit: tuckerga.gov/landusepetitions

UNITED STATES POSTAL SERVICE ®				Certific	cate of Maili	ng — Firm			
ame and Address of Sender Henry Bailey Morris, Manning & Martin, LLP 3343 Peachtree Road, NE, Suite 1600 Atlanta, Georgia 30326	TOTAL NO. of Pieces Listed by Sender 55 Postmaster, per (name of receiving	TOTAL NO. of Pieces Received at Post Office™	US POSTAGE MEPITNEY BOWES US POSTAGE MEPITNEY US POSTAGE MEPI						
USPS® Tracking Number	(Name, Street,	dress City, State, and ZIP ode™)	Postage	Fee	Special Handling	Parcel Airlift			
Firm-specific Identifier				ANTA	MAIN				
1.	3000 LANGFORD ROAD 3100 MEDLOCK BRIDG NORCROSS GA 30071		100	All	MAIN OST O				
2.	AHMED GEORGIA PRO 37249 ALLEPO DR NEWARK CA 94560	PERTY TRUST		MAR USPS P	2022 2				
3.	ALBE BRIAN 2234 WINDING WAY TUCKER GA 30084			FILLENNTA, G	A 30304				
4.	CONDOMINIUMS PO BOX 767847	BERSHAM AT NORTHLAKE							
5.	BEVEL PATRICIA N 2267 WENDER DR TUCKER GA 30084								
6.	BP AND JN LLC 1159 GAVINWOOD PL DECATUR GA 30033								
7.	BUNTING JOHN D & BU 2204 WINDING WAY TUCKER GA 30084								
8.	C F S INVESTMENT CO 3756 LAVISTA RD STE 3 TUCKER GA 30084				CIT	RECEIVED Y OF TUCKE			
9.	CHENG MINDER 12410 BERAGIO PL ALPHARETTA GA 30004	4				4/19/2022			

31

10.	CURCIO ALEXIS 2268 WENDER DR TUCKER GA 30084	
11.,	DAN CHAPMAN AND ASSOCIATES LLC P.O. BOX 1343 CONYERS GA 30012	ZIP 30326 \$ 007.50⁰ 02 4W 0000373718 MAR 10 2022
12.	DECIDE DEKALB DEVELOPMENT AUTHORITY 5355 MIRA SORRENTO PL STE 100 SAN DIEGO CA 92121	ITA MAKA
13.	DECIDE DEKALB DEVELOPMENT AUTHORITY 2 DECATUR TOWN CENTER STE 150 DECATUR GA 30030	ATLANTA MAYAV DOG
14.	DS AND SL LLC 3554 HABERSHAM AT NORTHLAKE RD TUCKER GA 30084	USPS MAR 10 DIZ
15.	FIDELITY BANK 160 CLAIREMONT AVE # 100 DECATUR 30030	FILMUTA, GA 30304
16.	FIDELITY NATIONAL BANK PO BOX 105075 ATLANTA GA 30348	
17.	GASM LLC 275 CARPENTER DR NE # 201 ATLANTA GA 30328	
18.	GUNTER JOHN W & GUNTER KAY S 2334 CASTLERIDGE CT TUCKER GA 30084	
19.	HEYWARD INCORPORATED (ATLANTA) 3590 HABERSHAM AT NORTHLA TUCKER GA 30084	
20.	HINES WILLIAM JACKSON II & HINES DAWN 2245 WENDER DR TUCKER GA 30084	
21.	IRELAND VALLEY PROPERTY HOLDINGS LLC 3546 HABERSHAM AT NORTHLAKE BLDG 5 TUCKER GA 30084	
22.	JR COMMERCIAL LLC 2844 TALISMAN CT NE ATLANTA GA 30345	RECEIVED CITY OF TUCKE
23.	KLEEMEIER ROBERT B & KLEEMEIER CAROL P 2135 STARFIRE DR NE ATLANTA GA 30345	04/19/2022
24.	KRAMER CHRISTOPHER J 2329 CASTLERIDGE CT MARIETTA GA 30064	PLANNING & ZONIN DEPARTMENT

.

25.	LAMPIRIS ELIAS & LAMPIRIS SANDRA 2212 WINDING WAY TUCKER GA 30084	
26.	LONG LYNN R 2284 WENDER DR TUCKER GA 30084	ZIP 30326 \$ 007.50° 02 4W 0000373718 MAR 10 2022
27.	MCINTOSH SOFYA M & MCINTOSH RICHARD LINCOLN 3621 WINBROOKE LN	LANTA MAIN OCC.
28.	NEW BRIDGE PROPERTIES LLC 9590 MEDLOCK BRIDGE RD # G DULUTH 30097	Rev O
29.	NEWTON JACK & KAY MICHAEL 2254 WENDER DR TUCKER GA 30084	US MAR 10 2022
30.	NORTHLAKE CRYSTAL LLC 240 WESTBROOK DR ACWORTH GA 30101	FILMNTA, GA 3030A
31.	NUCLEAR MEDICINE TECHNOLOGY CERTIFICATION BOARD INC. 3558 HABERSHAM AT NORTHLA	
32.	PASHCHENKO BRITTANY TODD & PASHCHENKO OLEKSANDR 2262 WENDER DR THOKED CA 20084	
33.	PBJ REALTY INVESTMENTS LLC 1159 GAVINWOOD PL DECATUR GA 30033	
34.	PH HABERSHAM LLC 3562 HABERSHAM AT NORTHLAKE BLDG J TUCKER GA 30084	
35.	PROFESSIONAL CASE MANAGEMENT SERVICES OF AMERICA INC 4298 OLD QUITMAN HWY	
36.	PUGH KENNETH W SR & PUGH LISA 2255 WENDER DR TUCKER GA 30084	
37.	RAXTER CECILIA R 2228 WINDING WAY TUCKER GA 30084	RECEIVED CITY OF TUCKE
38.	REDWINE CHARLES D II & REDWINE WANDA G 2282 WENDER DR TUCKER GA 30084	04/19/2022
39.	SANDERS DAVID E B III & SANDERS JOHNNIE L 3635 WINBROOKE LN TUCKER GA 30084	PLANNING & ZONING DEPARTMENT

-

40.	SDM NORTHLAKE LLC 1251 AVENUE OF THE AMERICAS FLOOR 50 NEW YORK NY 10020	
41.	SDM NORTHLAKE LLC 445 BISHOP ST STE 100 ATLANTA GA 30318	ZIP 30326 \$ 007.50⁰ 02 4W 0000373718MAR 10 2022
42.	SHEREE MANAGEMENT LLC 311 MONTROSE DR MCDONOUGH GA 30253	ANTA MAIN
43.	SLAWSON MARK & SLAWSON KATHY S 2242 WINDING WAY TUCKER GA 30084	AMAD OFTO
44.	SMITH GARY W & SMITH ONA B 3550 HABERSHAM AT NORTHLA TUCKER GA 30084	SPS R 2022 FFICE
45.	SPICKERMAN MARICELA CHAVEZ & SPICKERMAN JOHN F. III 2286 WENDER DR	RATA, GA 30304
46.	STONE JASON R & STONE KAREN W 2275 WENDER DR TUCKER GA 30084	
47.	SYCAMORE INVESTMENTS INC PO BOX 584 LITHONIA GA 30058	
48.	THRIVIKRAMAN K V & THRIVIKRAMAN SUBHASHINI 3629 WINBROOKE LN TUCKER GA 30084	
49.	TILLERY JAMES E & YUN MYLIHN MILLA 2220 WINDING WAY TUCKER GA 30084	
50.	TUCKER COMMONS LLC 5570 STONE CREEK DR STONE MOUNTAIN GA 30087	
51.	TUCKER MERIDIAN LLC 19241 BIRMINGHAM HWY ALPHARETTA GA 30004	
52.	WELLER ERIN LEIGH & DALTON BLAKE WALLER 3613 WINBROOKE LN TUCKER GA 30084	RECEIVED CITY OF TUCK
53.	WILLET GLENDA V 3528 HABERSHAM AT NORTHLA TUCKER GA 30084	04/19/2022
54.	WINDING VISTA RECREATION ASSOC PO BOX 643 TUCKER GA 30084	PLANNING & ZONI DEPARTMENT

55.	WINDING VISTA RECREATION INC PO BOX 643 TUCKER GA 30084	
		02 4W 0000373718MAR 10 2022



RECEIVED CITY OF TUCKER

04/19/2022

PLANNING & ZONING DEPARTMENT



Carl E. Westmoreland 404-504-7799 cwestmoreland@mmmlaw.com www.mmmlaw.com

April 5, 2022

Kylie Thomas Planner II Planning and Zoning City of Tucker, GA <u>kthomas@tuckerga.gov</u>

RE: 2245 and 2247 Northlake Parkway

Dear Kylie:

This letter is a report on the public participation meeting held for the applications which will be filed on the above property on March 30, 2022 at 6:00 p.m. in the 2247 Northlake building. Eleven people attended, although not all signed the sign-in sheet, which is attached to this letter. The meeting lasted from approximately 6:00 p.m. until 7:15 p.m.

Steve Martin of SDM and Hank Farmer of Third & Urban answered the questions which were asked as follows:

- 1. Will all units be rental? Yes.
- 2. Will the units be individually metered? No, because of conversion office building.
- What will be the unit mix?70% one bedroom, 30% two bedroom
- 4. What will the approximate rental be for the units? Market.
- 5. There are too many apartments in the area. There is still substantial demand.
- 6. Why can't you build condominiums? Impossibility of financing.
- 7. Will this encourage more apartments?Concrete and steel requirement will keep some out of the market.

15024397 vl

RECEIVED CITY OF TUCKER

04/19/2022

PLANNING & ZONING DEPARTMENT

MORRIS MANNING & MARTIN, LLP

Kelly Thomas April 5, 2022 Page 2

8		What is status of sewer and stormwater? These are issues we will address with the County.
9	•	Will any of the units be subsidized? No.
1	0.	Will each unit have its own controls for HVAC? Yes.
1	1.	Can you price this for workforce housing? We are pricing the units so that 47% of them are affordable at 120% of Tucker AMI.
1	2.	What about traffic safety in the area? There are substantially fewer cars with this development than if the office building were repopulated.
1	3.	Does this development incorporate the City's trail? Yes, it is along the townhome frontage.
1	4.	How many parking spaces are there per bedroom? There are many more spaces in the existing deck than this development could ever use.
1	5.	What is the projected buildout of the development? 14-16 months.
1	6.	Will there be any retail in the development? No.
relocatio	on of tl	ition to the above, the applicant spoke to the modification application and the he visitor parking to which the audience asked no questions. Please let me know if tions or need anything further.

Sincerely yours,

Carl E. Westmoreland, Jr.

RECEIVED CITY OF TUCKER

04/19/2022

PLANNING & ZONING DEPARTMENT

15024397 v1

Kelly Thomas April 5, 2022 Page 3

cc: Steve Martin (via email: sdm@sdmpartners.com) Hank Farmer (via email: hankf@thirdandurban.com)

> RECEIVED CITY OF TUCKER

> > 04/19/2022

PLANNING & ZONING DEPARTMENT

15024397 v1

Sign-in Sheet

Meeting Regarding 2245 and 2247 Northlake Parkway

Name	Address	Email Address
MAtthew Lee		mlee atucker nonthluke . com
LESLEY HIGH	2331 NORTHLAKE OT NE ATC	lesdhaha gmail. con
DuzanneBorche		Suzbblegmail.com
Tom Ulbricht	3571 Castlevidge Dr. Turker	ticelbr@ gmail.com
Janet Curtis	1887 Robin Hill Ct. Tucken	Cartisjan 843 @ Gmailicom
		5
		RECEIVED
		CITY OF TUCKER
		04/19/2022

PLANNING & ZONING DEPARTMENT

11074054 v1

NORTHLAKE TUCKER

03.08.2022

RECEIVED CITY OF TUCKER

04/19/2022

PLANNING & ZONING DEPARTMENT

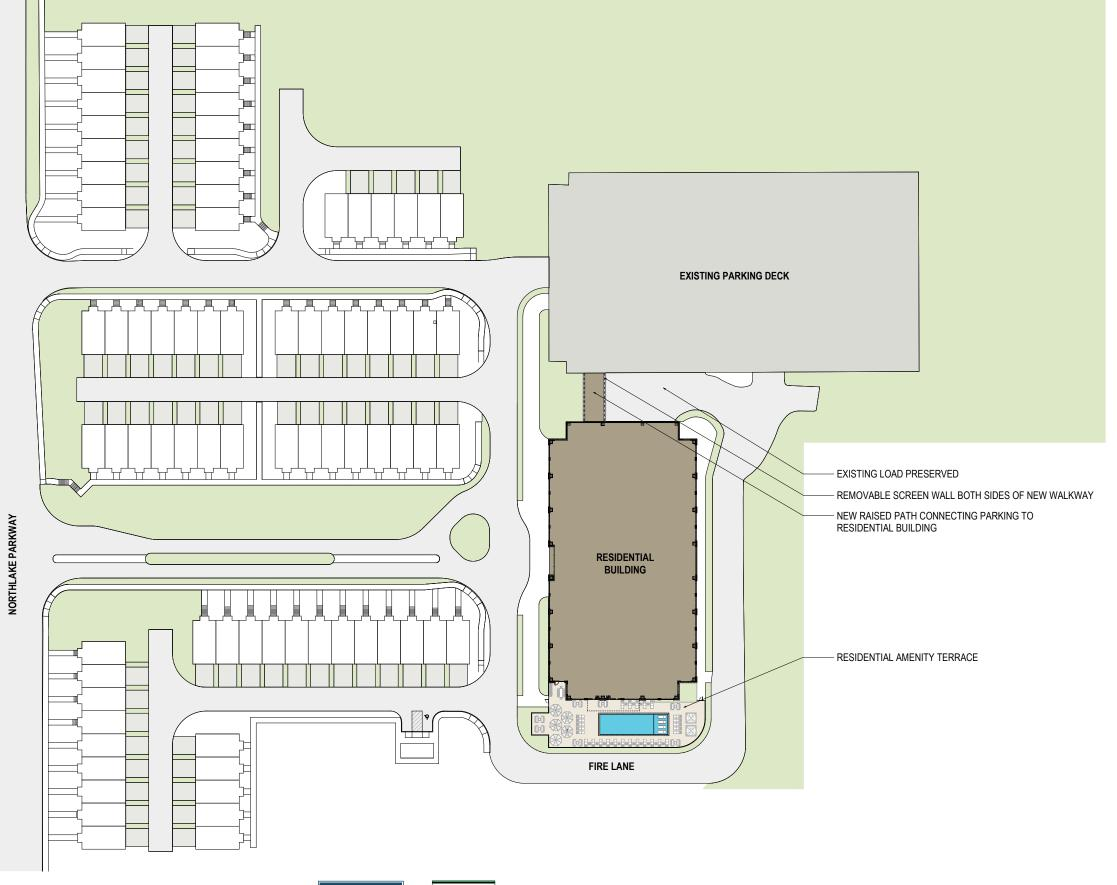
RZ-22-0002

Gensler URBAN





SITE PLAN



Gensler Urban



DEVELOPMENT SUMMARY

- Current Zoning: NL-2
- Site Area: 6.17 acres
- Proposed Use: Adaptive Reuse Multifamily
- Total Proposed Units: 216
- Density: 35 units/acre

RECEIVED CITY OF TUCKER

04/19/2022

PLANNING & ZONING DEPARTMENT



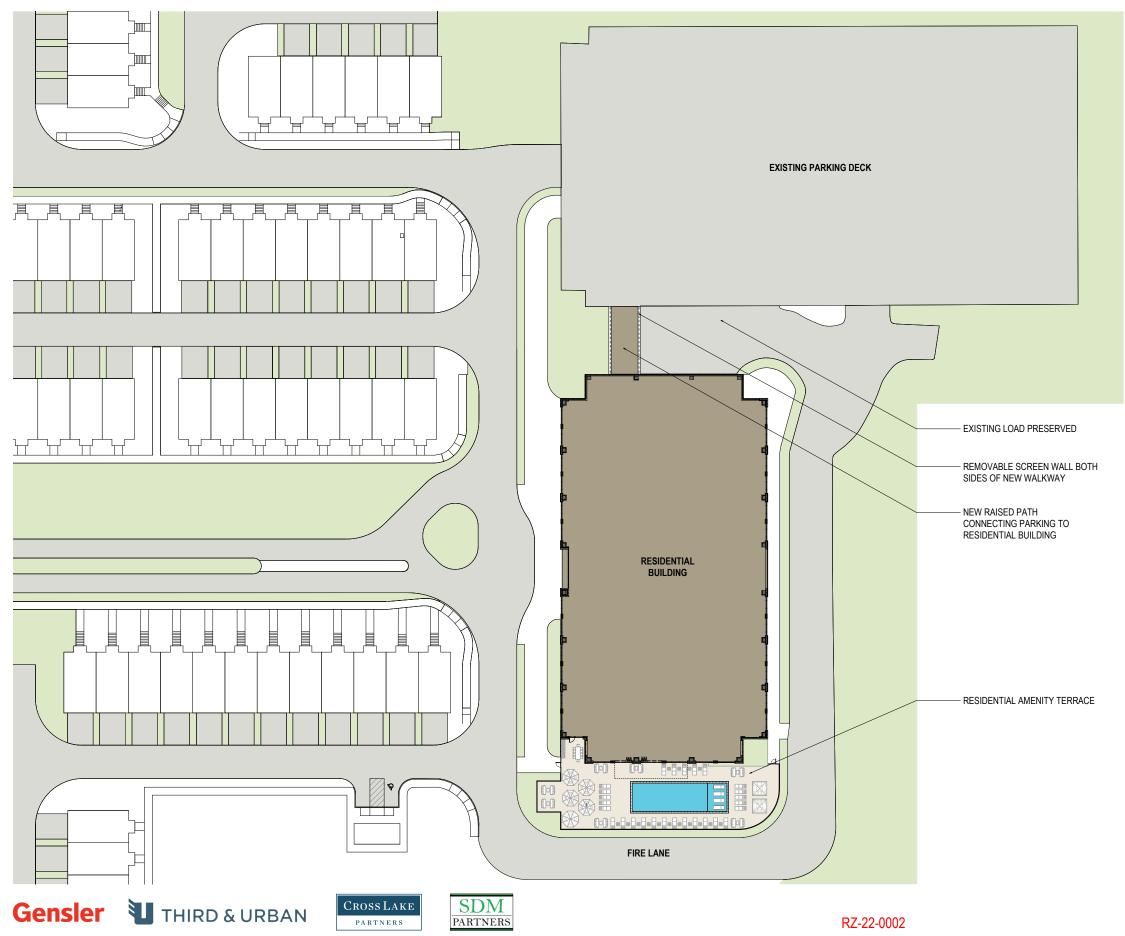
NTS

Northlake

03.08.2022

2

ENLARGED SITE PLAN



DEVELOPMENT SUMMARY

- Current Zoning: NL-2
- Site Area: 6.17 acres
- Proposed Use: Adaptive Reuse Multifamily
- Total Proposed Units: 216
- Density: 35 units/acre

RECEIVED CITY OF TUCKER

04/19/2022

PLANNING & ZONING DEPARTMENT



NTS

Northlake

03.08.2022

3

TYPICAL PLAN





DEVELOPMENT SUMMARY

- Total Proposed Units: 216
- Average Unit Size: 965 sf
- Unit Mix: 70% 1-bed, 30% 2-bed
- Total Rentable: 208,457 sf

RECEIVED CITY OF TUCKER

04/19/2022

PLANNING & ZONING DEPARTMENT



NTS

Northlake

03.08.2022

4

AERIAL VIEW

RECEIVED



Gensler URBAN



SEMI-AERIAL VIEW



Gensler URBAN



THANK YOU!

RECEIVED CITY OF TUCKER

04/19/2022





Environmental Site Analysis Report

SDM Northlake City of Tucker, Georgia April 2022



Prepared for: City of Tucker On Behalf of SDM Northlake 2247 Northlake Parkway Tucker, GA 30084 Prepared by: Kimley-Horn and Associates, Inc. 11720 Amber Park Drive Suite 600 Alpharetta, GA 30009 770-619-4280

RECEIVED CITY OF TUCKER

Kimley **Whorn**

04/19/2022

Environmental Site Analysis

1. <u>Conformance with the Comprehensive Plan</u>

SDM Northlake seeks to redevelop the existing Office property along of Northlake Parkway and Northlake Center Drive, including two (2) office buildings and one (1) parking deck. The site is located adjacent to commercial and residential areas. According to the site review, there are no FEMA floodplains, jurisdictional streams, wildlife habitat, or environmentally sensitive areas located within the property boundary.

SDM Northlake is seeking to demolish one (1) existing office building and to re-develop the front portion of the property in its location with approximately 80 Townhome Residential units. The second existing office building and parking deck are proposed to remain and are proposed to be converted to 200 Multifamily Residential units. Please refer to the site plan included for additional detail (Figure 5).

In accordance with the City of Tucker's Comprehensive Plan approved on April 23, 2018, the future use of the SDM Northlake property will maintain the City's vision of "preserving and improving neighborhoods" as well as "bolstering [the City's] economic base." The property seeks to repurpose an underutilized commercial development to further align with the City's vision.

2. Environmental Impacts of Proposed Project

The subject property totals approximately 14+/- acres and is located along of Northlake Parkway and Northlake Center Drive within the City of Tucker in DeKalb County, Georgia (Figure 1). An existing site survey was completed by Moreland Altobelli Associates, Inc. on August 24, 2017 (Figure 4).

A desktop analysis was performed using various online and GIS data sources to gain an understanding of the property's conditions and potential resources. These sources include wetlands, floodplains, streams/stream buffers, topography, slope, vegetation, and documented protected species and cultural resources. A detailed site delineation of streams and wetlands was not performed.

a. Wetlands

According to the National Wetlands Inventory (NWI), there are no mapped wetlands located within or adjacent to the property boundary. Known and potential aquatic resources are illustrated on Figure 2.

b. Floodplain

Areas classified as 100-year floodplains are subject to regulations that limit the extent to which development and fill activities can occur. According to the Federal Emergency Management Agency (FEMA) Flood Insurance Rate Map (FIRM) Information, the subject property does not contain 100-year floodplains (Zone A) and is illustrated on Figure 2.

c. Streams/Stream Buffers

Possible streams were identified using vegetative signatures on aerial photographs, topographic maps, and National Hydrography Datasets (NHD) (Figures 2 & 3). No jurisdictional streams or their respective stream buffers are located within the project boundary. A detailed stream delineation and official jurisdictional determination was not performed.

RECEIVED CITY OF TUCKER

kimley-horn.com

11720 Amber Park Drive, Suite 600, Alpharetta, GA 30009

770 619 9280 1 9/2022

d. Slopes Exceeding 25 percent over 10-foot Rise in Elevation

Using the *Stone Mountain, GA* USGS 7.5-Minute quadrangle topographic maps, slopes and draws were identified within the site boundaries (Figure 3). The land surface generally slopes from higher points in the southern portion of the property towards the northern portion of the site.

e. Vegetation

The subject site is dominated by urban development with associated parking lots with surrounding mixed pine/hardwood forests within the property boundary (Figure 2). The subject site is located within the Southern Outer Piedmont Ecoregion (Level IV) of Georgia.

f. Wildlife

An online review of protected wildlife and plant species was performed to assess threatened or endangered State and Federal species that have known occurrences on or near the site. The Federal list of species within the property boundary in DeKalb County was generated through the United States Fish and Wildlife Service (USFWS) Information for Planning and Consultation (IPaC) system query report and the State list was generated through the Georgia Department of Natural Resources (GADNR) Natural Heritage Program (NHP) Species of Concern list. These reports are included in Attachment B.

The IPaC report documented one (1) plant on the federal list in DeKalb County.

The Stone Mountain, GA, NW Quarter Quad reports did not document any species with state protection. Based on the desktop analysis of the subject project site, critical habitat for State and Federally protected species was not observed within the property boundary.

Туре	Common Name	Scientific Name	Federal or State Rank	Critical Habitat at This Location? (Y/N)
Plant	Michaux's Sumac	Rhus michauxii	FE; E	N
	Key: FE= Federally Endangered, T= State Endangered			

At the present time, the State of Georgia does not have state regulations that require State protected species investigations for privately funded projects. The list of State species both with and without protection are intended to provide the project with a level of due diligence to satisfy decision making. Based on the information provided by USFWS and GADNR, no suitable habitat for protected species is not located within the property boundary.

g. Archeological/Historical Sites

An online review of available resources was performed to assess known listed sites that may have cultural or historic significance (Attachment C). The restricted public access database of the *National Register of Historic Places (NRHP)*, did not result in any historic sites within one (1) mile of the property. A review of the *Georgia Natural, Archaeological, and Historic Resources Geographic Information System (GNAHRGIS)* database was performed and did not result in any designated or listed cultural resource located within one (1) mile of the proposed project site. Based on the current land use plan, it is reasonably probable that direct impacts to cultural resources and their viewsheds are not expected to occur.

RECEIVED CITY OF TUCKER

04/19/2022

kimley-horn.com

11720 Amber Park Drive, Suite 600, Alpharetta, GA 30009

770.619.4230 & ZONING DEPARTMENT

3. Project Implementation Measures

a. Protection of Environmentally Sensitive Areas

The site does not contain any additional environmentally sensitive areas i.e. floodplains, slopes exceeding 25 percent, river corridors, etc.

b. Protection of Water Quality

The site utilizes existing stormwater management and will continue to utilize onsite stormwater management.

c. Minimization of Negative Impacts on Existing Infrastructure

The project proposes to demolish one (1) existing office building in order to re-develop to property and construct townhomes. One (1) parking garage and one (1) existing office building will remain onsite and are proposed to be converted to multifamily residential use.

d. Minimization on Archeological/Historically Significant Areas

There are no known archeological/historically significant areas within the property boundary.

e. Minimization of Negative Impacts on Environmentally Stressed Communities

Proposed improvements to the site will avoid environmental impacts. There are no indications that the site contains environmentally stressed communities.

f. Creation and Preservation of Green Space and Open Space

There is no net change in the allotment of green space and open space on the site.

g. Protection of Citizens from the Negative Impacts of Noise and Lighting

The site is currently developed and proposes re-zoning/development. Impacts to noise or lighting impacts to citizens will be minimized and avoided if possible.

h. Protection of Parks and Recreational Green Space

The property is currently developed and proposes re-zoning/development. Existing parks and recreational green space surrounding the site will not be impacted by the property.

i. Minimization of Impacts to Wildlife Habitats

The site is currently developed and proposes re-zoning/development. No suitable habitat of Federally or State Listed species is located within the property boundary. There are no impacts anticipated to wildlife or wildlife habitats within the property boundary.

Summary

RECEIVED CITY OF TUCKER

Based on our Environmental Site Analysis, it is reasonably probable that the proposed project would not encroach upon or adversely affect environmental, cultural, or historic resources. Should additional permitting be needed,

kimley-horn.com	
-----------------	--

11720 Amber Park Drive, Suite 600, Alpharetta, GA 30009

770.619.4280 & ZONING DEPARTMENT

Attachments

Attachment A: Project Figures Figure 1: Vicinity Map Figure 2: FEMA Floodplains, NWI, & NHD Map Figure 3: USGS Topographic Map Figure 4: Existing Boundary Survey Figure 5: Master Plan

Attachment B: IPaC Report and GADNR QQ Rare Elements Report

Attachment C: NRHP Map and GNAHRGIS Map

RECEIVED CITY OF TUCKER

04/19/2022

kimley-horn.com

11720 Amber Park Drive, Suite 600, Alpharetta, GA 30009

770 619 4230 & ZONING DEPARTMENT

Page | **4**

Attachment A:

Project Figures

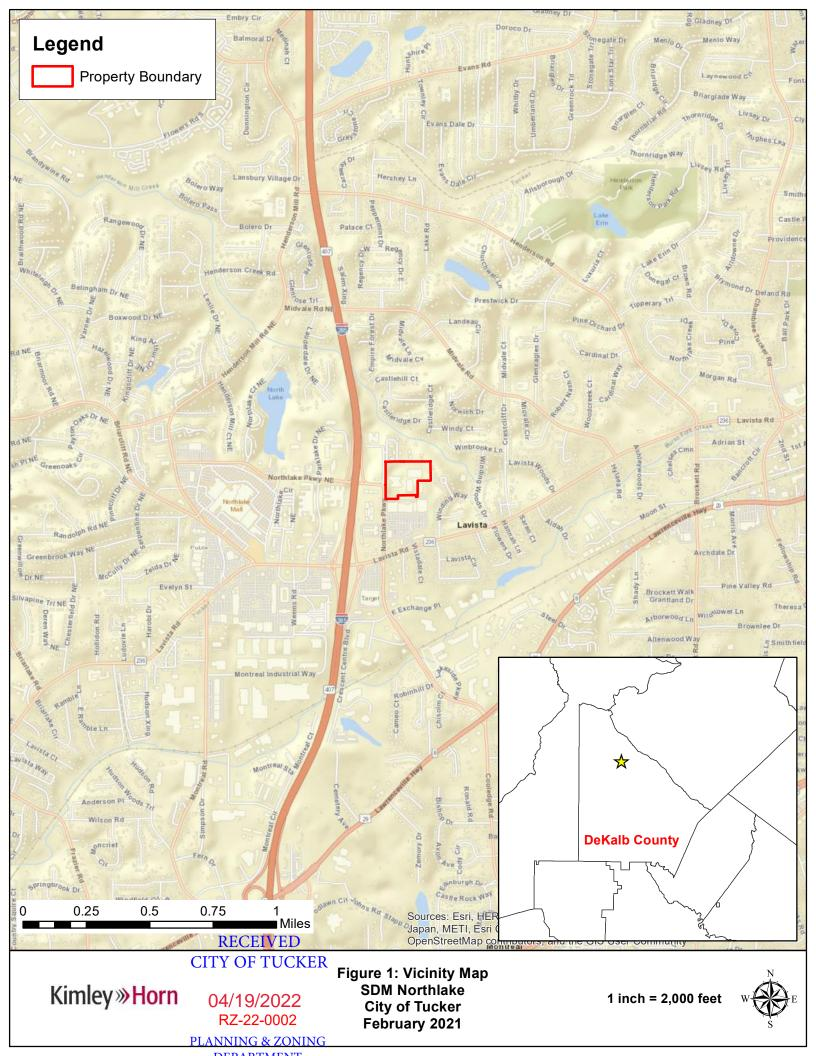
RECEIVED CITY OF TUCKER

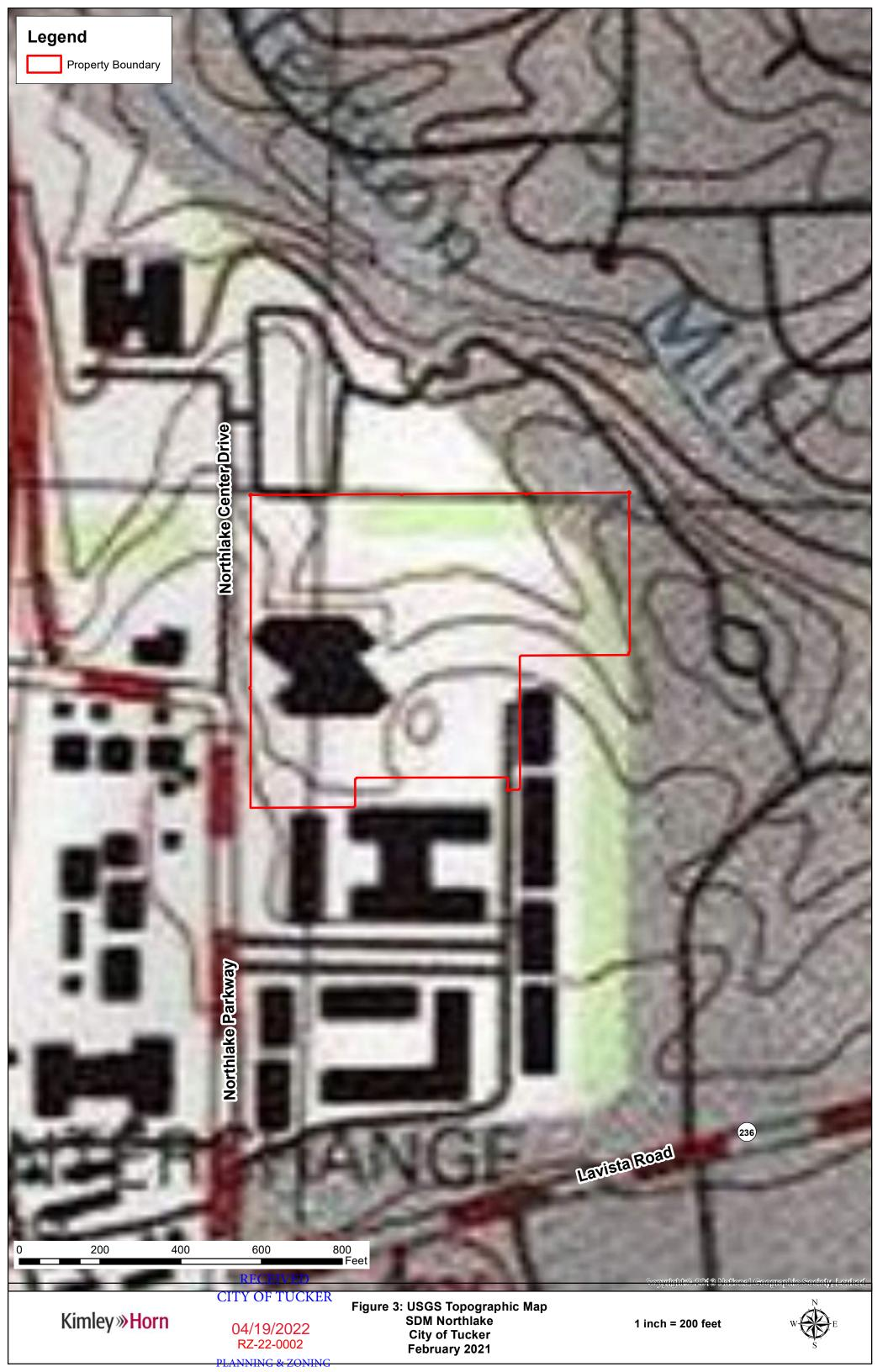
04/19/2022

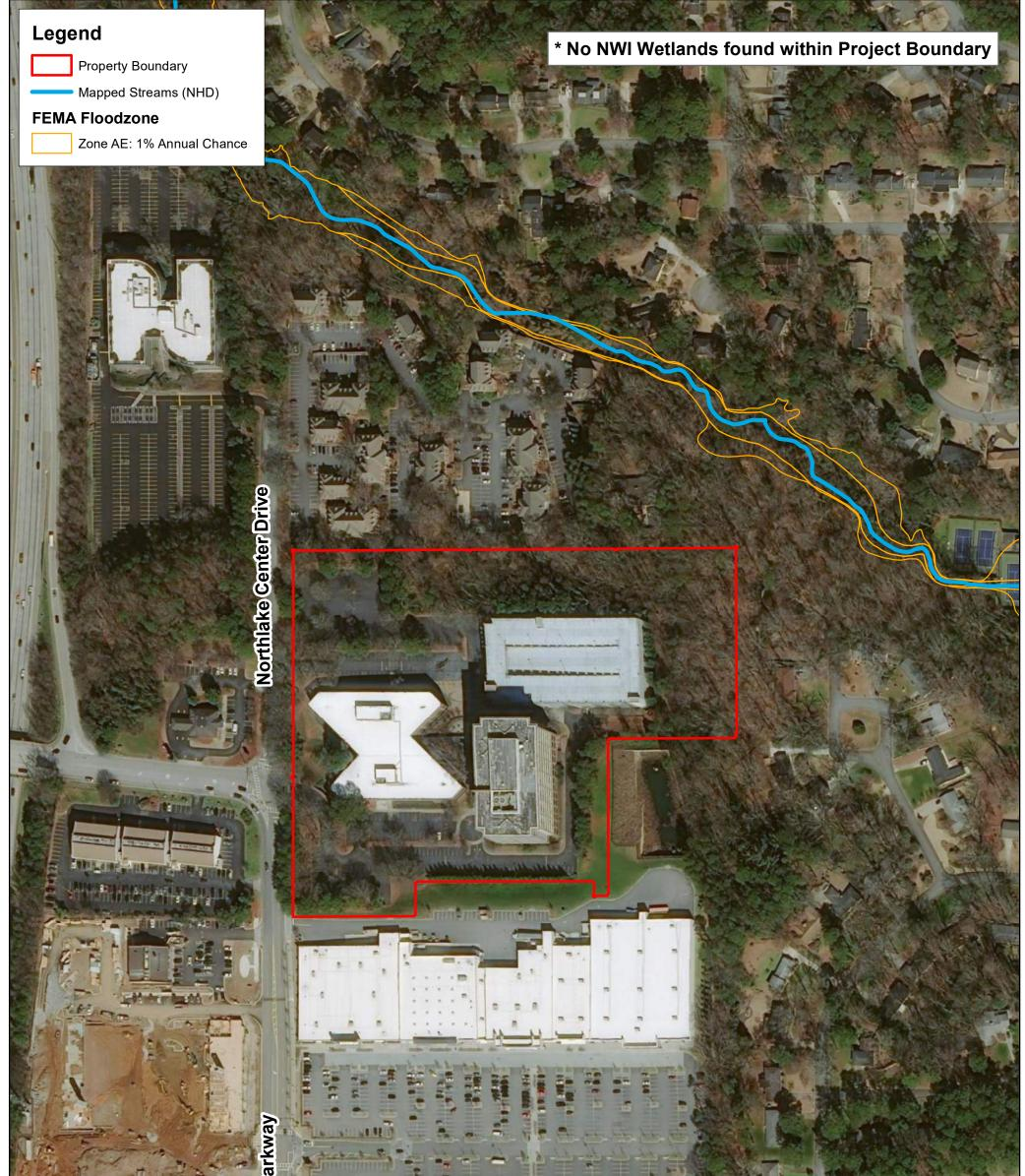
PLANNING & ZONING DEPARTMENT

770 619 4280

kimley-horn.com







	Northlake Bar Northlake Bar		236 NISEAROAR Cecogregitios, CNES/Altibus D.S., USDA, U	Jeces, Acero Cerlib, Iceix,
Kimley »Horn	CITY OF TUCKER 04/19/2022 RZ-22-0002	Figure 2: FEMA Floodplains, National Wetland Inventory (NWI), National Hydrography Dataset (NHD) Map SDM Northlake City of Tucker	1 inch = 200 feet	W

PLANNING & ZONING **DEPARTMENT**

City of Tucker February 2021



Items Corresponding to Schedule B

tes Corresponding to Special Ex I Republic National Title Insuran mmitment No.: 2-35515(R1) ective Date: July 24, 2017 at 5:0	
	Cash to Georgia Power Company, dated September 13, 1932, filed for record November 26, orded in Deed Book 373, Page 589, Records of DeKalb County, Georgia. (Affects property; hown.)
	ITED
INTENTIONALLY OMIT	TED
	ITED
	& Associates to Georgia Power Company, dated September 23, 1971, filed for record 9:55 a.m., recorded in Deed Book 2730, Page 20, aforesaid Records. (Affects property; hown.)
Associates, a partnersh Partnership Agreement	obligations as contained in that certain Easement from R. G. Talman to LaVista Perimeter hip composed of Glenn E. Hicks, Jr., Curtis 0. Hicks, and Max R. Johnson under a dated April 30, 1971, dated June 30, 1972, filed for record August 23, 1972 at 9:55 a.m., 2870, Page 317, aforesaid Records. (Affects property as shown.)
a partnership under Agr Johnson and Robert E. Co., a limited partnersh dated November 24, 19	obligations as contained in that certain Warranty Deed from LaVista Perimeter Associates, reement dated April 30, 1971, by and among Glenn E. Hicks, Jr., Curtis 0. Hicks, Max R. McAfee, Jr. to Richard Heller, Frances H. Cahen, Phillis H. Rosenthal and 200 E. 38th St. ip, in which limited partnership Allan Stillman and Stanley Stillman are the General Partners, 975, filed for record December 3, 1975 at 9:37 a.m., recorded in Deed Book 3422 Page 69, fects property as shown.)
dated March 18, 1980, 1	Kalb County Sewer Easement from CA Southern Investors, Ltd. to DeKalb County, Georgia, filed for record March 19, 1980 at 3:51 p.m., recorded in Deed Book 4236, Page 246, fects property as shown.)
	TTED
Telephone and Telegra	communication Right-of-Way Easement from The Vanderbilt University to Southern Bell ph Company, dated May 27, 1980, filed for record June 26, 1980 at 12:41 p.m., recorded in 9 403, aforesaid Records. (Affects property as shown.)
	ent from CA Southern Investors, Ltd. to Georgia Power Company, dated February 28, 1980, I980 at 1:19 p.m., recorded in Deed Book 4292, Page 164, aforesaid Records. (Affects
	nt from CA Southern Investors, Ltd. to Southern Bell Telephone and Telegraph Company, ed for record May 11, 1990 at 8:30 a.m., recorded in Deed Book 6700, Page 314, aforesaid erty as shown.)
October 16, 1997, filed	uthern Investors, Ltd. to BellSouth Telecommunications, Inc., a Georgia corporation, dated for record January 12, 1998 at 8:30 a.m., recorded in Deed Book 9788, Page 755, ects property as shown.)
	TED
	ſTED
	TED
evidenced by that certai LLC, a Delaware limited dated as of August 1, 20 aforesaid Records; as a Offer by and between E September 9, 2010 at 1 amended by that certair ECM Tucker, LLC and A	f that certain Lease Agreement and right of first offer, including right of first offer, as in Memorandum of Lease and Notice of Right of First Offer by and between ECM Tucker, d liability company ("Landlord") and AT&T Services, Inc., a Delaware corporation ("Tenant"), 008, filed for record August 7, 2008 at 3:09 p.m., recorded in Deed Book 20985, Page 439, amended by that certain Amended and Restated Memorandum of Lease and Right of First ECM Tucker, LLC and AT&T Services, Inc., a Delaware corporation, undated, filed for record 1:10 a.m., recorded in Deed Book 22123, Page 654, aforesaid Records; as further in Amended and Restated Memorandum of Lease and Right of First Offer by and between AT&T Services, Inc., a Delaware corporation, undated, filed for record at Deed Book 22123, Page 660, aforesaid Records. (Affects property; Not survey related.)
	Agreement contains a right of first offer which has been waived for the insured transaction. appear in the final policy if enforceable waiver of right of first offer is delivered at or prior to
	TTED
County, dated effective Deed Book 22123, Page	nts, Covenants, Conditions and Restrictions by the Development Authority of DeKalb as of September 3, 2010, filed for record September 9, 2010 at 11:10 a.m., recorded in e 634, aforesaid Records; but omitting any restriction based on race, color, religion, sex,

icap, familial status, or national origin unless and only to the extent that said covenant (a) is exempt unde Chapter 42, Section 3607 of the United States Code or (b) relates to handicap but does not discriminate against handicapped persons. (Affect property as shown.)

(Z) All those matters as disclosed by that certain plat recorded in Plat Book 218, Page 93, aforesaid Records. (Affects [/] property as shown.)

Survey Notes

A Topcon GTS-313 Total Station with (EDM) Electronic Distance Meter was used to obtain the angular and linear measurements for this survey.

The field data upon which this plat is based has a closure precision of one foot in 13,307 feet, an angular error of 12 seconds per angle point, and was adjusted using compass rule.

This plat has been calculated for closure and found to be accurate within one foot in 1,136,645 feet.

There are 1,527 regular parking spaces and 31 handicap parking spaces located on the Property.

There is no evidence of Earth moving work.

There is no evidence of currently ongoing Building construction and Building additions.

There is no evidence of any changes in street right of way.

The property has direct access to Northlake Parkway which is an accepted public street or highway.

There is no evidence of cemeteries or burial grounds.

There is no evidence of the site being used as a solid waste dump, storage of hazardous waste, a sump, or sanitary landfill.

All field measurements matched record dimensions within the precision requirements of ALTA/ACSM specifications unless otherwise shown.

Bearings are based on the axle found in the northeast corner of of property and the 1/2 inch rebar found at the southeasterly corner of the property. Forming a bearing of S00°12'00"E.

By observed above ground evidence, no undisturbed stream buffers were found on the property.

There are no party walls located on the subject property.

There are offsite easements that benefit the subject property.

This surveyor has not been advised of any designated wetland areas on the property.

The subject property abuts and has direct, physical access to Northlake Center Drive and Northlake Parkway, each a publicly dedicated right-of-way.

The subject property is contiguous with the easements established in the document recorded in Deed Book 2870, Page 317 and Deed Book 3422, Page 69, in the Register's Office of DeKalb County, along all common boundaries.

Location of utilities are based on observed evidence and markings provided by a utility locator.

FLOOD NOTE:

By graphic plotting only, this property is in zone "X" Flood Insurance Rate Map Number 13089C0076J which bears an effective date of 05-16-13 and is Not in a special flood hazard area by contact dated 08-23-2017 to the National Flood Insurance Program http://www.fema.gov/ we have learned this community does currently participate in the program, no field surveying was performed to determine this zone and an elevation certificate may be needed to verify this determination or apply for a variance from the Federal Emergency Management Agency.

Recorded Legal Description

All that tract or parcel of land lying and being in Land Lot 210 of the 18th District, DeKalb County, Georgia, and being more particularly described as follows:

Beginning at a PK nail found on the eastern right-of-way line of Northlake Parkway (80-foot right-ofway), said PK nail located a distance of 1,148.70 feet, as measured northeasterly along said right-of-way line of Northlake Parkway, and following the curvature thereof, from the intersection of the eastern rightof-way line of Northlake Parkway with the northerly right-of-way line of LaVista Road (also known as State Route 236) (right-of-way width varies); running along said right-of-way line of Northlake Parkway, North 00 degrees 00 minutes 30 seconds East a distance of 296.50 feet to a 1/2-inch rebar found at the intersection of said right-of-way line of Northlake Parkway with the eastern right-of-way line of Northlake Center Drive (right-of-way width varies); running thence along said right-of-way line of Northlake Center Drive, North 00 degrees 00 minutes 30 seconds East a distance of 478.30 feet to a 1/2-inch rebar found; thence leaving the eastern right-of way line of Northlake Center Drive, and running North 89 degrees 37 minutes 30 seconds East a distance of 937.90 feet to a 1-inch axle found at stone on the land lot line dividing Land Lots 210 and 211, aforesaid district and county; running thence along said land lot line, South 00 degrees 12 minutes 00 seconds East a distance of 402.80 feet to a 1/2-inch rebar found; thence leaving said land lot line, and running South 89 degrees 49 minutes 50 seconds West a distance of 272.70 feet to a 1/2-inch rebar found; running thence South 00 degrees 10 minutes 10 seconds East a distance of 333.00 feet to a PK nail found; running thence South 89 degrees 49 minutes 30 seconds West a distance of 30.00 feet to a PK nail found; running thence North 00 degrees 10 minutes 30 seconds West a distance of 31.00 feet to a PK nail set; running thence South 89 degrees 49 minutes 30 seconds West a distance of 378.66 feet to a PK nail found; running thence South 00 degrees 10 minutes 30 seconds East a distance of 73.30 feet to a PK nail found; running thence South 89 degrees 49 minutes 30 seconds West a distance of 259.16 feet to the PK nail found at the Point of Beginning.

Said property contains 597,905 square feet (13.726 acres) more or less, and is more particularly shown on ALTA/ACSM Land Title Survey prepared for ECM by Moreland Altobell Associates, Inc., bearing the seal and certification of Michael Dorman-Potthoff, Georgia Registered Land Surveyor No. 2597, dated May 29, 2008, which said survey is by this reference incorporated herein and made a part hereof.

The lands surveyed, shown and described hereon are the same lands as described in the Old Republic National Title Insurance Company Commitment No. 2-35515(R1), with an effective date of July 24, 2017 at 5:00 p.m.

1

DRI (AS

CENTER

AKE TH PU

JH MD

 δO

ΜZ

IOR THL A. (VARIABLE

り ト

ROAD)

XAN VAN

MERL

- Z r

À

4Ki R

ルト

RKWA

ゼ

エ

VOR o' PU

0

ROA

XAN

Ъ

א גיצן

SIGN ESMT

SIGN -BELL SOUTH

1/2" REBAR

ACCESS

BACKFLOW

PREVENTER

BACKFLOW

PREVENTER

ABOVE

ROCKÍ WAL

>POB

SIGN ESMTS

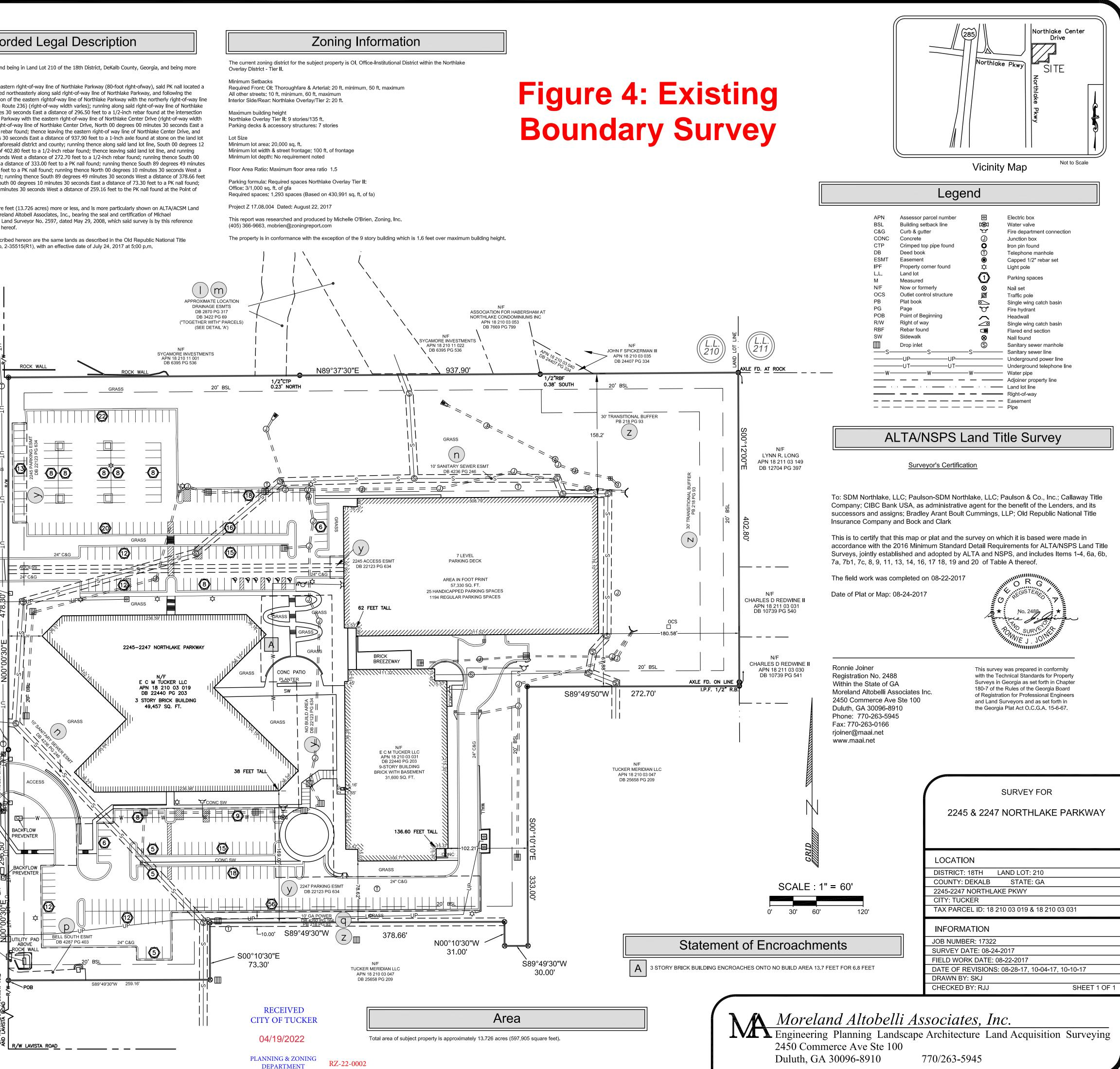
DB 22123 PG 634

(0

DB

DB 22123 PG 6

Minimum Setbacks



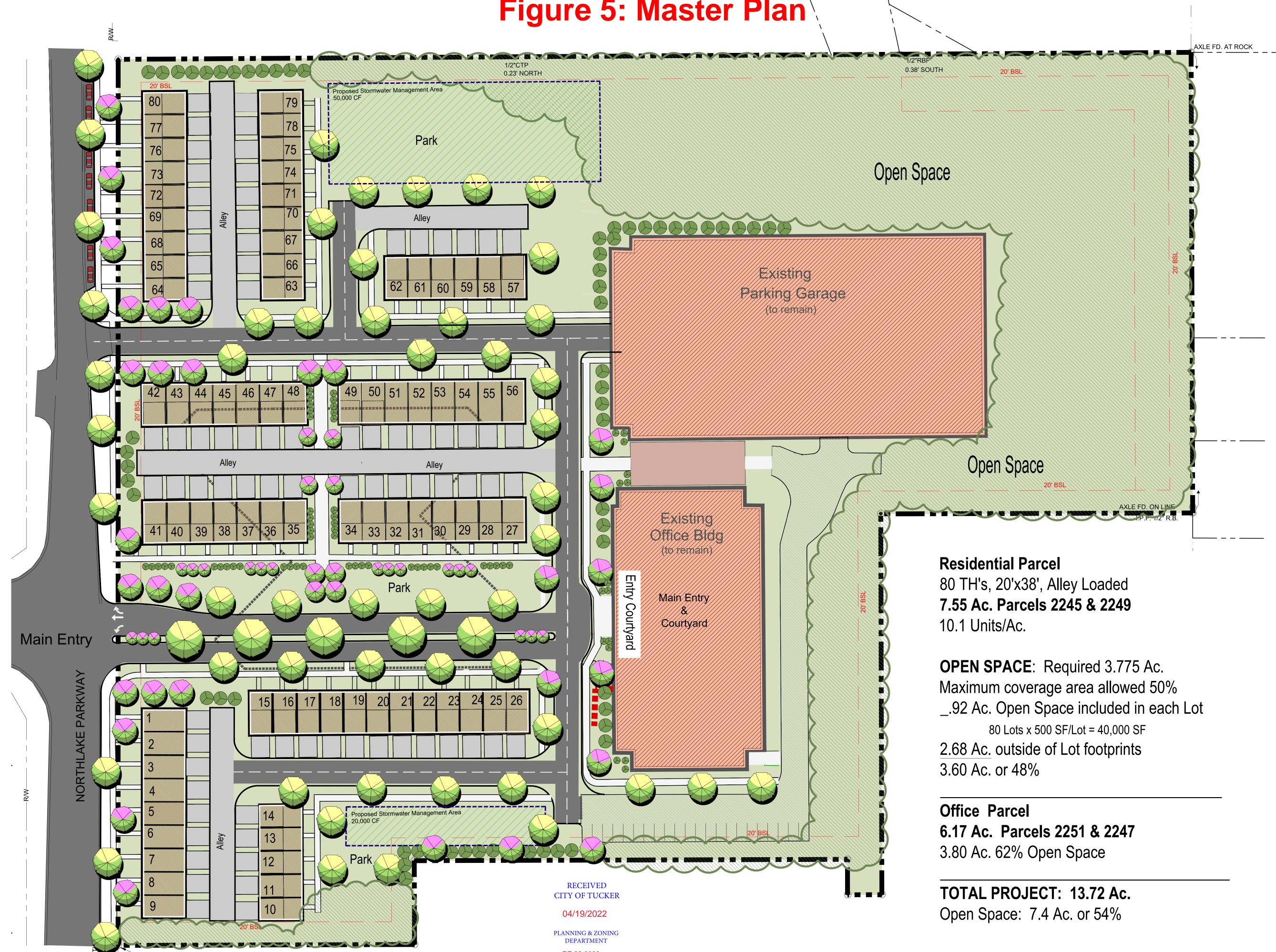


Figure 5: Master Plan



Attachment B:

IPaC Report GADNR QQ Rare Elements Report

> RECEIVED CITY OF TUCKER

> > 04/19/2022

PLANNING & ZONING DEPARTMENT

kimley-horn.com

11720 Amber Park Drive, Suite 600, Alpharetta, GA 30009

770 619 4280

IPaC resource list

This report is an automatically generated list of species and other resources such as critical habitat (collectively referred to as *trust resources*) under the U.S. Fish and Wildlife Service's (USFWS) jurisdiction that are known or expected to be on or near the project area referenced below. The list may also include trust resources that occur outside of the project area, but that could potentially be directly or indirectly affected by activities in the project area. However, determining the likelihood and extent of effects a project may have on trust resources typically requires gathering additional site-specific (e.g., vegetation/species surveys) and project-specific (e.g., magnitude and timing of proposed activities) information.

Below is a summary of the project information you provided and contact information for the USFWS office(s) with jurisdiction in the defined project area. Please read the introduction to each section that follows (Endangered Species, Migratory Birds, USFWS Facilities, and NWI Wetlands) for additional information applicable to the trust resources addressed in that section.

Location

DeKalb County, Georgia



Local office

Georgia Ecological Services Field Office

└ (706) 613-9493**i** (706) 613-6059

355 East Hancock Avenue Room 320 Athens, GA 30601

RECEIVED CITY OF TUCKER

04/19/2022

PLANNING & ZONING DEPARTMENT

Endangered species

This resource list is for informational purposes only and does not constitute an analysis of project level impacts.

The primary information used to generate this list is the known or expected range of each species. Additional areas of influence (AOI) for species are also considered. An AOI includes areas outside of the species range if the species could be indirectly affected by activities in that area (e.g., placing a dam upstream of a fish population even if that fish does not occur at the dam site, may indirectly impact the species by reducing or eliminating water flow downstream). Because species can move, and site conditions can change, the species on this list are not guaranteed to be found on or near the project area. To fully determine any potential effects to species, additional site-specific and project-specific information is often required.

Section 7 of the Endangered Species Act **requires** Federal agencies to "request of the Secretary information whether any species which is listed or proposed to be listed may be present in the area of such proposed action" for any project that is conducted, permitted, funded, or licensed by any Federal agency. A letter from the local office and a species list which fulfills this requirement can **only** be obtained by requesting an official species list from either the Regulatory Review section in IPaC (see directions below) or from the local field office directly.

For project evaluations that require USFWS concurrence/review, please return to the IPaC website and request an official species list by doing the following:

- 1. Draw the project location and click CONTINUE.
- 2. Click DEFINE PROJECT.
- 3. Log in (if directed to do so).
- 4. Provide a name and description for your project.
- 5. Click REQUEST SPECIES LIST.

Listed species¹ and their critical habitats are managed by the <u>Ecological Services Program</u> of the U.S. Fish and Wildlife Service (USFWS) and the fisheries division of the National Oceanic and Atmospheric Administration (NOAA Fisheries²).

Species and critical habitats under the sole responsibility of NOAA Fisheries are **not** shown on this list. Please contact <u>NOAA Fisheries</u> for <u>species under their jurisdiction</u>.

- 1. Species listed under the <u>Endangered Species Act</u> are threatened or endangered; IPaC also shows species that are candidates, or proposed, for listing. See the <u>listing status page</u> for more information. IPaC only shows species that are regulated by USFWS (see FAQ).
- 2. <u>NOAA Fisheries</u>, also known as the National Marine Fisheries Service (NMFS), is an office of the National Oceanic and Atmospheric Administration within the Department of Commerce.

The following species are potentially affected by activities in this location:

RECEIVED CITY OF TUCKER

Flowering F	lants
-------------	-------

04/19/2022

NAME

STATUS

2/9

Endangered

Michaux's Sumac Rhus michauxii Wherever found No critical habitat has been designated for this species. <u>https://ecos.fws.gov/ecp/species/5217</u>

Critical habitats

Potential effects to critical habitat(s) in this location must be analyzed along with the endangered species themselves.

THERE ARE NO CRITICAL HABITATS AT THIS LOCATION.

Migratory birds

Certain birds are protected under the Migratory Bird Treaty Act¹ and the Bald and Golden Eagle Protection Act².

Any person or organization who plans or conducts activities that may result in impacts to migratory birds, eagles, and their habitats should follow appropriate regulations and consider implementing appropriate conservation measures, as described <u>below</u>.

- 1. The <u>Migratory Birds Treaty Act</u> of 1918.
- 2. The Bald and Golden Eagle Protection Act of 1940.

Additional information can be found using the following links:

- Birds of Conservation Concern <u>http://www.fws.gov/birds/management/managed-species/</u> <u>birds-of-conservation-concern.php</u>
- Measures for avoiding and minimizing impacts to birds <u>http://www.fws.gov/birds/management/project-assessment-tools-and-guidance/</u> <u>conservation-measures.php</u>
- Nationwide conservation measures for birds <u>http://www.fws.gov/migratorybirds/pdf/management/nationwidestandardconservationmeasures.pdf</u>

The birds listed below are birds of particular concern either because they occur on the <u>USFWS Birds</u> of <u>Conservation Concern</u> (BCC) list or warrant special attention in your project location. To learn more about the levels of concern for birds on your list and how this list is generated, see the FAQ <u>below</u>. This is not a list of every bird you may find in this location, nor a guarantee that every bird on this list will be found in your project area. To see exact locations of where birders and the general public have sighted birds in and around your project area, visit the <u>E-bird data mapping tool</u> (Tip: enter your location, desired date range and a species on your list). For projects that occur pffvthe Atlantic Coast, additional maps and models detailing the relative occurrence and <u>abundance of birds</u> species on your list are available. Links to additional information about Atlantic Coast birds, and other important information about your migratory bird list, including how to proper()4/16/2022and use your migratory bird report, can be found <u>below</u>.

For guidance on when to schedule activities or implement avoidance and minimization measures to reduce impacts to migratory birds on your list, click on the PROBABILITY OF PRESENCE SUMMARY at the top of your list to see when these birds are most likely to be present and breeding in your project area.

NAME

BREEDING SEASON (IF A BREEDING SEASON IS INDICATED FOR A BIRD ON YOUR LIST, THE BIRD MAY BREED IN YOUR PROJECT AREA SOMETIME WITHIN THE TIMEFRAME SPECIFIED, WHICH IS A VERY LIBERAL ESTIMATE OF THE DATES INSIDE WHICH THE BIRD BREEDS ACROSS ITS ENTIRE RANGE. "BREEDS ELSEWHERE" INDICATES THAT THE BIRD DOES NOT LIKELY BREED IN YOUR PROJECT AREA.)
Breeds May 1 to Jun 30
Breeds Apr 28 to Jul 20
Breeds Apr 20 to Aug 20
Breeds May 1 to Sep 5
Breeds May 1 to Jul 31
Breeds Apr 1 to Jul 31 RECEIVED CITY OF TUCKER
04/19/2022 Breeds May 10 to Sep 10 PLANNING & ZONING DEPARTMENT

Breeds elsewhere

Rusty Blackbird Euphagus carolinus This is a Bird of Conservation Concern (BCC) throughout its range in the continental USA and Alaska.

Breeds May 10 to Aug 31

Wood Thrush Hylocichla mustelina This is a Bird of Conservation Concern (BCC) throughout its range in the continental USA and Alaska.

Probability of Presence Summary

The graphs below provide our best understanding of when birds of concern are most likely to be present in your project area. This information can be used to tailor and schedule your project activities to avoid or minimize impacts to birds. Please make sure you read and understand the FAQ "Proper Interpretation and Use of Your Migratory Bird Report" before using or attempting to interpret this report.

Probability of Presence (

Each green bar represents the bird's relative probability of presence in the 10km grid cell(s) your project overlaps during a particular week of the year. (A year is represented as 12 4-week months.) A taller bar indicates a higher probability of species presence. The survey effort (see below) can be used to establish a level of confidence in the presence score. One can have higher confidence in the presence score if the corresponding survey effort is also high.

How is the probability of presence score calculated? The calculation is done in three steps:

- 1. The probability of presence for each week is calculated as the number of survey events in the week where the species was detected divided by the total number of survey events for that week. For example, if in week 12 there were 20 survey events and the Spotted Towhee was found in 5 of them, the probability of presence of the Spotted Towhee in week 12 is 0.25.
- 2. To properly present the pattern of presence across the year, the relative probability of presence is calculated. This is the probability of presence divided by the maximum probability of presence across all weeks. For example, imagine the probability of presence in week 20 for the Spotted
- Towhee is 0.05, and that the probability of presence at week 12 (0.25) is the maximum of any week of the year. The relative probability of presence on week 12 is 0.25/0.25 = 1; at week 20 it is 0.05/0.25 = 0.2.
- 3. The relative probability of presence calculated in the previous step undergoes a statistical conversion so that all possible values fall between 0 and 10, inclusive. This is the probability of presence score.

To see a bar's probability of presence score, simply hover your mouse cursor over the bar. CITY OF TUCKER

Breeding Season (=)

Yellow bars denote a very liberal estimate of the time-frame inside which the bird breeds $ac \frac{1}{2} \frac{1}{2}$

Survey Effort (|)

Vertical black lines superimposed on probability of presence bars indicate the number of surveys performed for that species in the 10km grid cell(s) your project area overlaps. The number of surveys is expressed as a range, for example, 33 to 64 surveys.

PLANNING & ZONING

DEPARTMENT

To see a bar's survey effort range, simply hover your mouse cursor over the bar.

No Data (–)

A week is marked as having no data if there were no survey events for that week.

Survey Timeframe

Surveys from only the last 10 years are used in order to ensure delivery of currently relevant information. The exception to this is areas off the Atlantic coast, where bird returns are based on all years of available data, since data in these areas is currently much more sparse.

Tell me more about conservation measures I can implement to avoid or minimize impacts to migratory birds.

Nationwide Conservation Measures describes measures that can help avoid and minimize impacts to all birds at any location year round. Implementation of these measures is particularly important when birds are most likely to occur in the project area. When birds may be breeding in the area, identifying the locations of any active nests and avoiding their destruction is a very helpful impact minimization measure. To see when birds are most likely to occur and be breeding in your project area, view the Probability of Presence Summary. Additional measures or permits may be advisable depending on the type of activity you are conducting and the type of infrastructure or bird species present on your project site.

What does IPaC use to generate the migratory birds potentially occurring in my specified location?

The Migratory Bird Resource List is comprised of USFWS <u>Birds of Conservation Concern (BCC)</u> and other species that may warrant special attention in your project location.

The migratory bird list generated for your project is derived from data provided by the <u>Avian Knowledge Network</u> (<u>AKN</u>). The AKN data is based on a growing collection of <u>survey</u>, <u>banding</u>, <u>and citizen science datasets</u> and is queried and filtered to return a list of those birds reported as occurring in the 10km grid cell(s) which your project intersects, and that have been identified as warranting special attention because they are a BCC species in that area, an eagle (<u>Eagle Act</u> requirements may apply), or a species that has a particular vulnerability to offshore activities or development.

Again, the Migratory Bird Resource list includes only a subset of birds that may occur in your project area. It is not representative of all birds that may occur in your project area. To get a list of all birds potentially present in your project area, please visit the <u>AKN Phenology Tool</u>.

What does IPaC use to generate the probability of presence graphs for the migratory birds potentially occurring in my specified location?

The probability of presence graphs associated with your migratory bird list are based on data provided by the <u>Avian Knowledge Network (AKN)</u>. This data is derived from a growing collection of <u>survey, banding, and citizen</u> <u>science datasets</u>.

Probability of presence data is continuously being updated as new and better information becomes available. To learn more about how the probability of presence graphs are produced and how to interpret them, go the Probability of Presence Summary and then click on the "Tell me about these graphs" link.

RECEIVED

How do I know if a bird is breeding, wintering, migrating or present year-round in my project area CITY OF TUCKER

To see what part of a particular bird's range your project area falls within (i.e. breeding, wintering, migrating or year-round), you may refer to the following resources: <u>The Cornell Lab of Ornithology All About Birds Bird Guide</u>, 2022 (if you are unsuccessful in locating the bird of interest there), the <u>Cornell Lab of Ornithology Neotropical Birds</u> guide. If a bird on your migratory bird species list has a breeding season associated with it, if that bird bbes become ZONING in your project area, there may be nests present at some point within the timeframe specified. If "BreedsDEPARTMENT elsewhere" is indicated, then the bird likely does not breed in your project area.

What are the levels of concern for migratory birds?

Migratory birds delivered through IPaC fall into the following distinct categories of concern:

- 1. "BCC Rangewide" birds are <u>Birds of Conservation Concern</u> (BCC) that are of concern throughout their range anywhere within the USA (including Hawaii, the Pacific Islands, Puerto Rico, and the Virgin Islands);
- 2. "BCC BCR" birds are BCCs that are of concern only in particular Bird Conservation Regions (BCRs) in the continental USA; and
- 3. "Non-BCC Vulnerable" birds are not BCC species in your project area, but appear on your list either because of the <u>Eagle Act</u> requirements (for eagles) or (for non-eagles) potential susceptibilities in offshore areas from certain types of development or activities (e.g. offshore energy development or longline fishing).

Although it is important to try to avoid and minimize impacts to all birds, efforts should be made, in particular, to avoid and minimize impacts to the birds on this list, especially eagles and BCC species of rangewide concern. For more information on conservation measures you can implement to help avoid and minimize migratory bird impacts and requirements for eagles, please see the FAQs for these topics.

Details about birds that are potentially affected by offshore projects

For additional details about the relative occurrence and abundance of both individual bird species and groups of bird species within your project area off the Atlantic Coast, please visit the <u>Northeast Ocean Data Portal</u>. The Portal also offers data and information about other taxa besides birds that may be helpful to you in your project review. Alternately, you may download the bird model results files underlying the portal maps through the <u>NOAA NCCOS</u> <u>Integrative Statistical Modeling and Predictive Mapping of Marine Bird Distributions and Abundance on the Atlantic Outer Continental Shelf</u> project webpage.

Bird tracking data can also provide additional details about occurrence and habitat use throughout the year, including migration. Models relying on survey data may not include this information. For additional information on marine bird tracking data, see the <u>Diving Bird Study</u> and the <u>nanotag studies</u> or contact <u>Caleb Spiegel</u> or <u>Pam</u> <u>Loring</u>.

What if I have eagles on my list?

If your project has the potential to disturb or kill eagles, you may need to <u>obtain a permit</u> to avoid violating the Eagle Act should such impacts occur.

Proper Interpretation and Use of Your Migratory Bird Report

The migratory bird list generated is not a list of all birds in your project area, only a subset of birds of priority concern. To learn more about how your list is generated, and see options for identifying what other birds may be in your project area, please see the FAQ "What does IPaC use to generate the migratory birds potentially occurring in my specified location". Please be aware this report provides the "probability of presence" of birds within the 10 km grid cell(s) that overlap your project; not your exact project footprint. On the graphs provided, please also look carefully at the survey effort (indicated by the black vertical bar) and for the existence of the "no data" indicator (a red horizontal bar). A high survey effort is the key component. If the survey effort bar or no data bar means a lack of data and, therefore, a lack of certainty about presence of the species. This list is not perfect; it is simply a starting point for identifying what birds of concern have the potential to be in your project area, when they might be there, and if they might be breeding (which means nests might be present). The list helps you know what to look for to confirm presence, and helps guide you in knowing when to implement conservation measures to avoid or minimize potential impacts from your project activities, should presence be confirmed. To learn more about <u>ECEIVED</u> conservation measures, visit the FAQ "Tell me about conservation measures I can implement to avoid <u>OTMINO 22E_UCKER</u> impacts to migratory birds" at the bottom of your migratory bird trust resources page.

04/19/2022

PLANNING & ZONING DEPARTMEN779

Facilities

National Wildlife Refuge lands

Any activity proposed on lands managed by the <u>National Wildlife Refuge</u> system must undergo a 'Compatibility Determination' conducted by the Refuge. Please contact the individual Refuges to discuss any questions or concerns.

THERE ARE NO REFUGE LANDS AT THIS LOCATION.

Fish hatcheries

THERE ARE NO FISH HATCHERIES AT THIS LOCATION.

Wetlands in the National Wetlands Inventory

Impacts to <u>NWI wetlands</u> and other aquatic habitats may be subject to regulation under Section 404 of the Clean Water Act, or other State/Federal statutes.

For more information please contact the Regulatory Program of the local <u>U.S. Army Corps of</u> <u>Engineers District</u>.

THERE ARE NO KNOWN WETLANDS AT THIS LOCATION.

Data limitations

The Service's objective of mapping wetlands and deepwater habitats is to produce reconnaissance level information on the location, type and size of these resources. The maps are prepared from the analysis of high altitude imagery. Wetlands are identified based on vegetation, visible hydrology and geography. A margin of error is inherent in the use of imagery; thus, detailed on-the-ground inspection of any particular site may result in revision of the wetland boundaries or classification established through image analysis.

The accuracy of image interpretation depends on the quality of the imagery, the experience of the image analysts, the amount and quality of the collateral data and the amount of ground truth verification work conducted. Metadata should be consulted to determine the date of the source imagery used and any mapping problems.

Wetlands or other mapped features may have changed since the date of the imagery or field work. There may be occasional differences in polygon boundaries or classifications between the information depicted on the map and the actual conditions on site.

RECEIVED CITY OF TUCKER

DEPARTMENT

Data exclusions

Certain wetland habitats are excluded from the National mapping program because of the limitations of aeria/19/2022 imagery as the primary data source used to detect wetlands. These habitats include seagrasses or submerged aquatic vegetation that are found in the intertidal and subtidal zones of estuaries and nearshore coastal waters. PLANNING & ZONING

Some deepwater reef communities (coral or tuberficid worm reefs) have also been excluded from the inventory. These habitats, because of their depth, go undetected by aerial imagery.

Data precautions

Federal, state, and local regulatory agencies with jurisdiction over wetlands may define and describe wetlands in a different manner than that used in this inventory. There is no attempt, in either the design or products of this inventory, to define the limits of proprietary jurisdiction of any Federal, state, or local government or to establish the geographical scope of the regulatory programs of government agencies. Persons intending to engage in activities involving modifications within or adjacent to wetland areas should seek the advice of appropriate federal, state, or local agencies concerning specified agency regulatory programs and proprietary jurisdictions that may affect such activities.

NOTFORCONSULTATIO

RECEIVED CITY OF TUCKER

04/19/2022

PLANNING & ZONING DEPARTMENT

9/9

Stone Mountain, GA, NW Quarter Quad

All Tracked Natural Elements With or Without Protection Status

0 element records in list

ANIMALS

NATURAL COMMUNITIES

OTHER NATURAL ELEMENTS

PLANTS

RECEIVED CITY OF TUCKER

04/19/2022

Attachment C:

NRHP Map GNAHRGIS Map

> RECEIVED CITY OF TUCKER

> > 04/19/2022

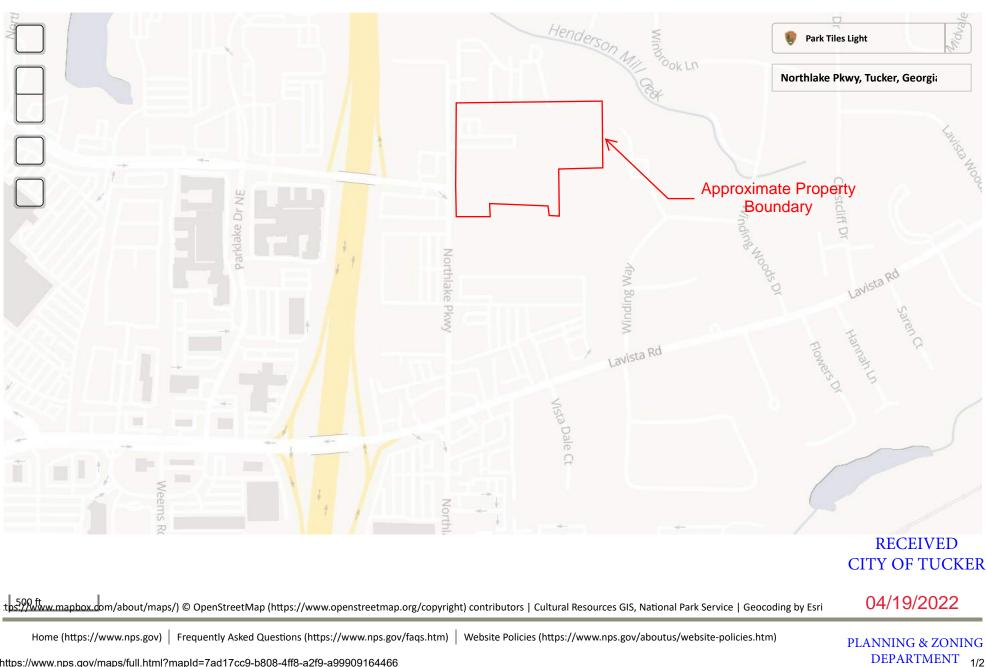
PLANNING & ZONING DEPARTMENT RZ-22-0002

770 619 4280

National Register of Historic Places

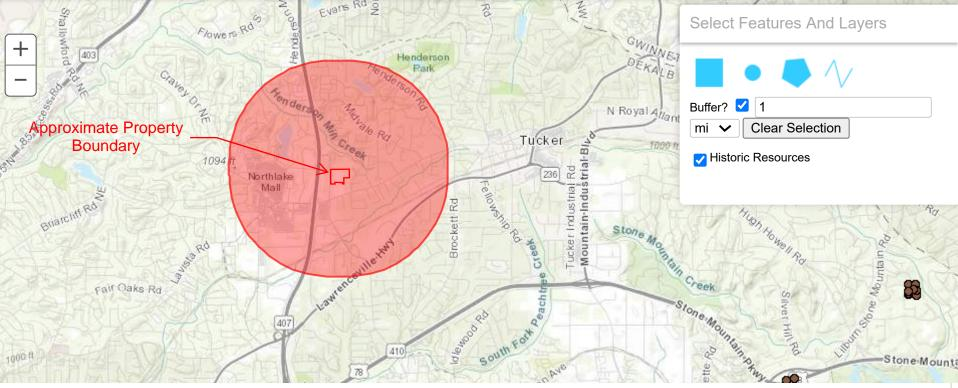
Public, non-restricted data depicting National Register spatial data processed by the Cultural Resources GIS facility. ...

National Park Service U.S. Department of the Interior



-95^H

GNAHRGIS Map He nde (Son Mi Evans Rd 2 Sha llowford Flowers Rd 9 +403



RECEIVED **CITY OF TUCKER**

04/19/2022